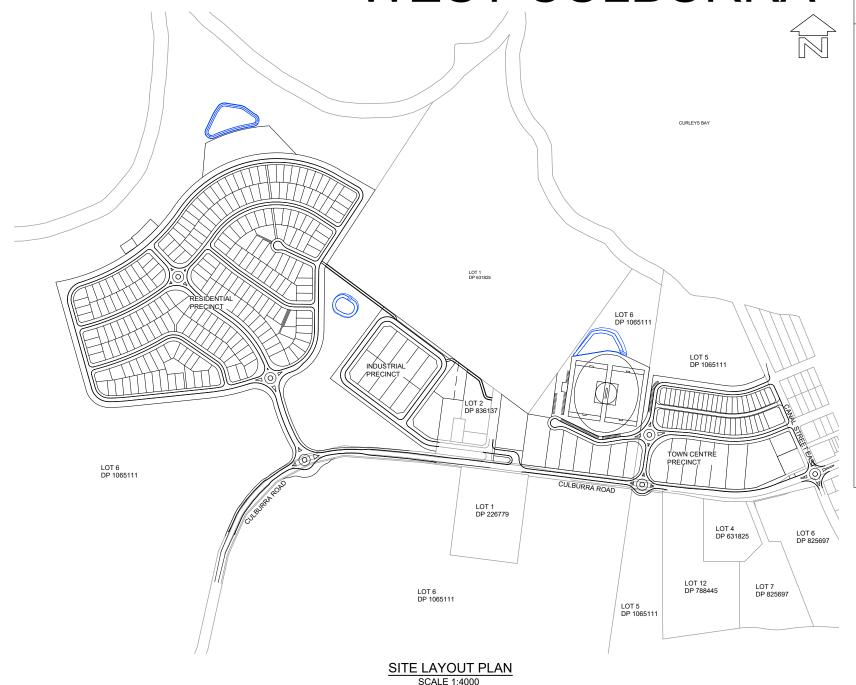
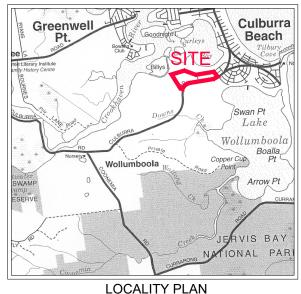
# PRELIMINARY ENGINEERING DRAWINGS FOR PROPOSED MIXED-USE SUBDIVISION AT

WEST CULBURRA



#### DRAWING SCHEDULE

Į		
	25405-100	COVER SHEET AND INDEX PLAN
	25405-101	PRELIMINARY RESIDENTIAL PRECINCT LAYOUT PLAN
	25405-102	PRELIMINARY INDUSTRIAL PRECINCT LAYOUT PLAN
	25405-103	PRELIMINARY TOWN CENTRE PRECINCT LAYOUT PLAN
	25405-104	PRELIMINARY OVERALL CONCEPT ROUNDABOUT 01 DESIGN
	25405-105	PRELIMINARY CONCEPT ROUNDABOUT 01 DESIGN
	25405-106	ROUNDABOUT 01 VEHICLE MOVEMENT LAYOUT PLAN SHEET 01
	25405-107	ROUNDABOUT 01 VEHICLE MOVEMENT LAYOUT PLAN SHEET 02
	25405-108	PRELIMINARY ROUNDABOUT 01 SIGHT LINE LAYOUT PLAN
	25405-109	PRELIMINARY CONCEPT INDUSTRIAL ENTRY AND EXIT LAYOUT PLAN
	25405-110	PRELIMINARY CONCEPT INDUSTRIAL ENTRY AND EXIT VEHICLE
		MOVEMENTS AND SIGHT DISTANCE LAYOUT PLAN
	25405-111	PRELIMINARY CONCEPT ROUNDABOUT 02 LAYOUT PLAN
	25405-112	PRELIMINARY CONCEPT ROUNDABOUT 02 DESIGN
	25405-113	ROUNDABOUT 02 VEHICLE MOVEMENT LAYOUT PLAN
	25405-114	PRELIMINARY ROUNDABOUT 02 SIGHT LINE LAYOUT PLAN
	25405-115	PRELIMINARY CONCEPT ROUNDABOUT 03 LAYOUT PLAN
	25405-116	PRELIMINARY CONCEPT ROUNDABOUT 03 DESIGN
	25405-117	ROUNDABOUT 03 VEHICLE MOVEMENT LAYOUT PLAN SHEET 01
	25405-118	ROUNDABOUT 03 VEHICLE MOVEMENT LAYOUT PLAN SHEET 02
	25405-119	PRELIMINARY ROUNDABOUT 03 SIGHT LINE LAYOUT PLAN
	25405-120	PRELIMINARY TYPICAL ROAD CROSS SECTIONS PLAN SHEET 01
	25405-121	PRELIMINARY TYPICAL ROAD CROSS SECTIONS PLAN SHEET 02
	25405-122	PRELIMINARY TYPICAL ROAD CROSS SECTIONS PLAN SHEET 03
	25405-123	PRELIMINARY TYPICAL ROAD CROSS SECTIONS PLAN SHEET 04
	25405-124	PRELIMINARY TYPICAL ROAD CROSS SECTIONS PLAN SHEET 05
	25405-125	WESTERN POND CONCEPT LAYOUT PLAN
	25405-126	CENTRAL POND CONCEPT LAYOUT PLAN
	25405-127	EASTERN POND CONCEPT LAYOUT PLAN
	25405-128	TYPICAL WESTERN AND EASTERN POND CROSS SECTIONS PLAN



CARTODRAFT AUST P/L

THE CONTRACTOR IS TO VERIFY THE LOCATION OF ALL EXISTING SERVICES PRIOR TO COMMENCEMENT OF CONSTRUCTION AND SHE RESPONSIBLE. AT THE CONTRACTOR'S EXPENSE, FOR ANY REPAIRS TO DAMAGE CAUSED DURING CONSTRUCTION.



DESIGN

DRAWN

CHECK'D

CJG

CJG

MJP

REV DESCRIPTION

MAP DRAWN & PUBLISHED BY allen price & scarratts pty Itd COVER SHEET AND INDEX PLAN

OVER CULBURRA ROAD AT CULBURRA BEACH FOR SEALARK PTY LTD

1:4000 (AT A1 ORIGINAL)

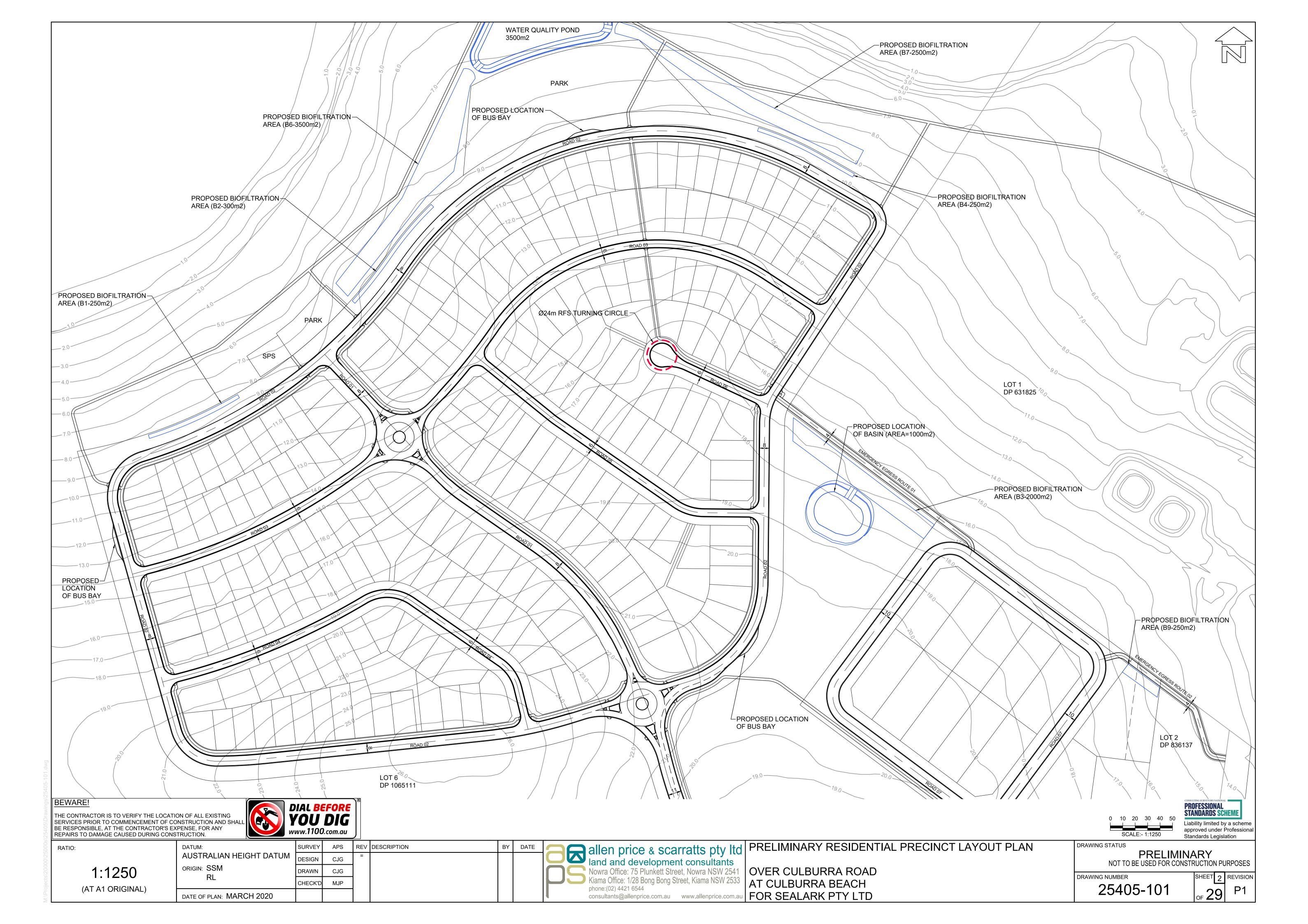
AUSTRALIAN HEIGHT DATUM ORIGIN: SSM DATE OF PLAN: MARCH 2020

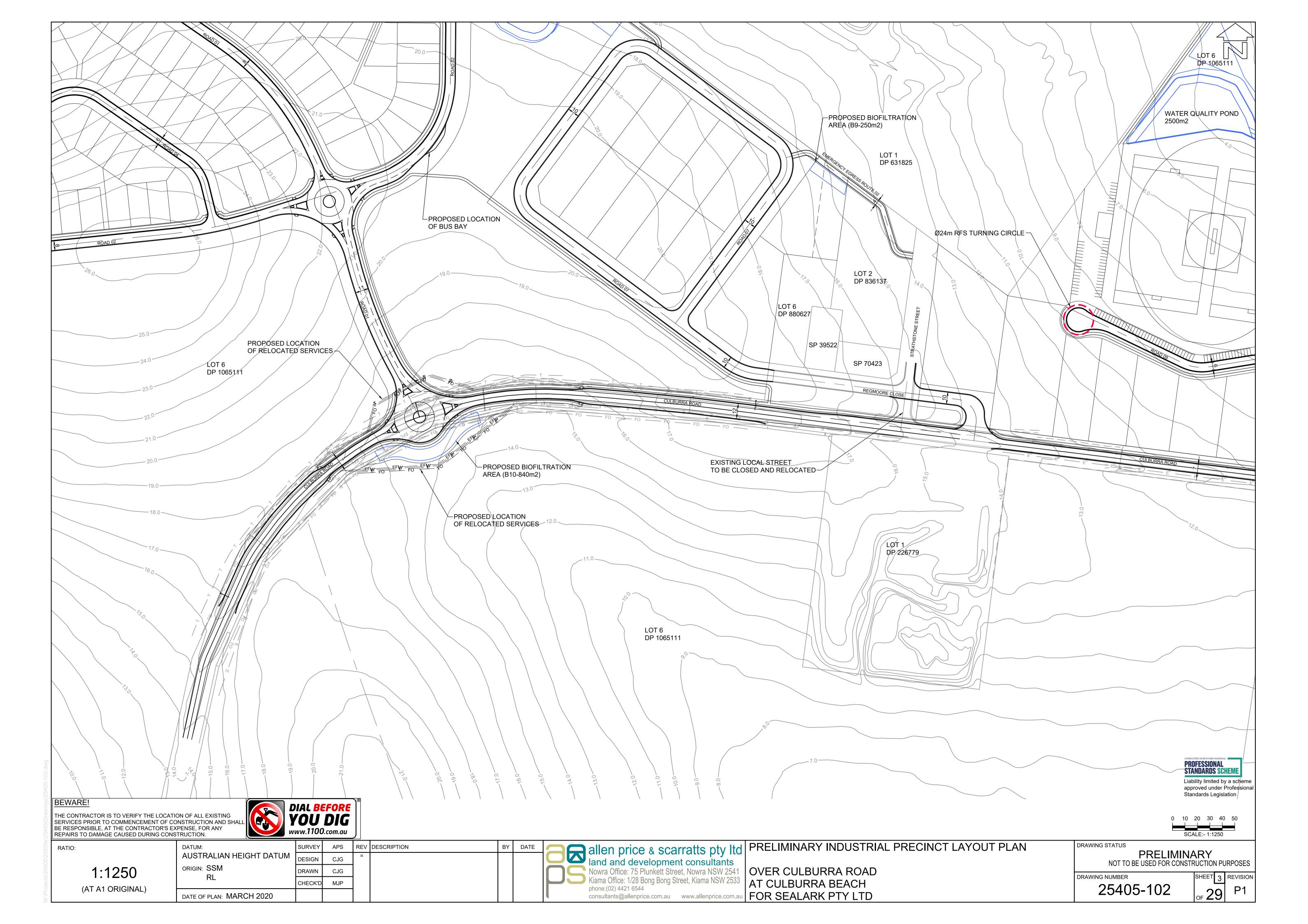
land and development consultants Nowra Office: 75 Plunkett Street, Nowra NSW 2541 Kiama Office: 1/28 Bong Bong Street, Kiama NSW 2533

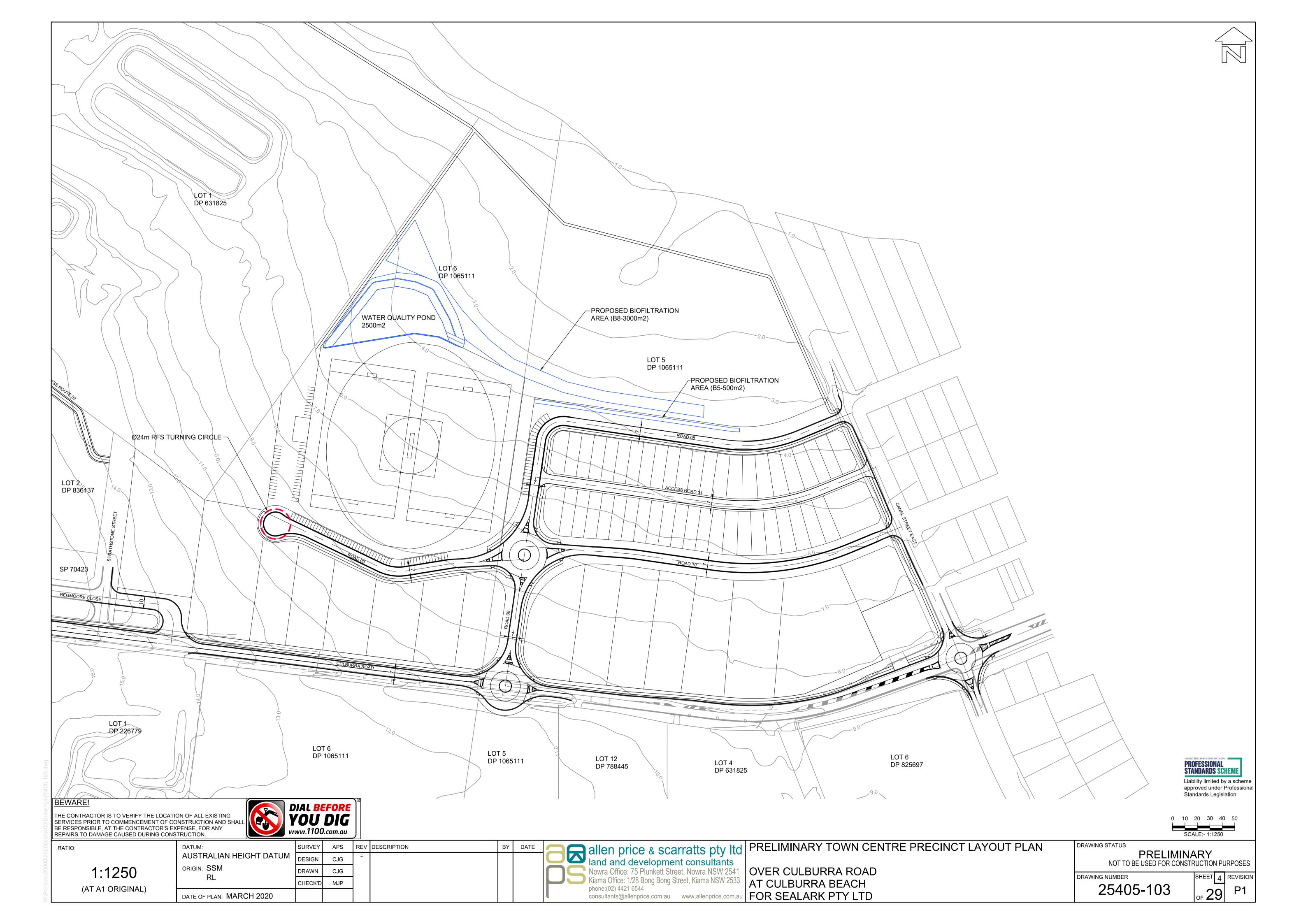
**PRELIMINARY** 

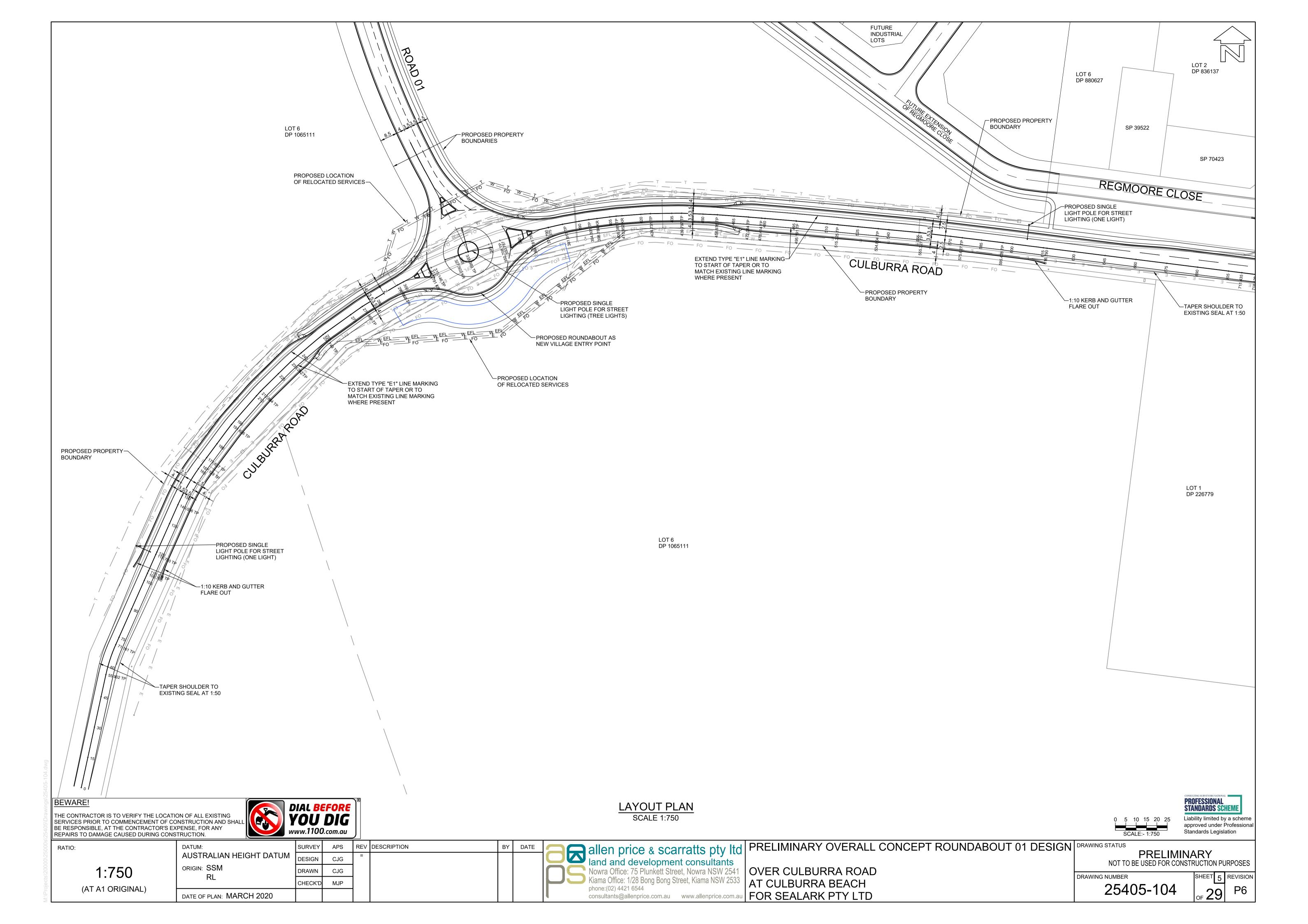
DRAWING NUMBER 25405-100

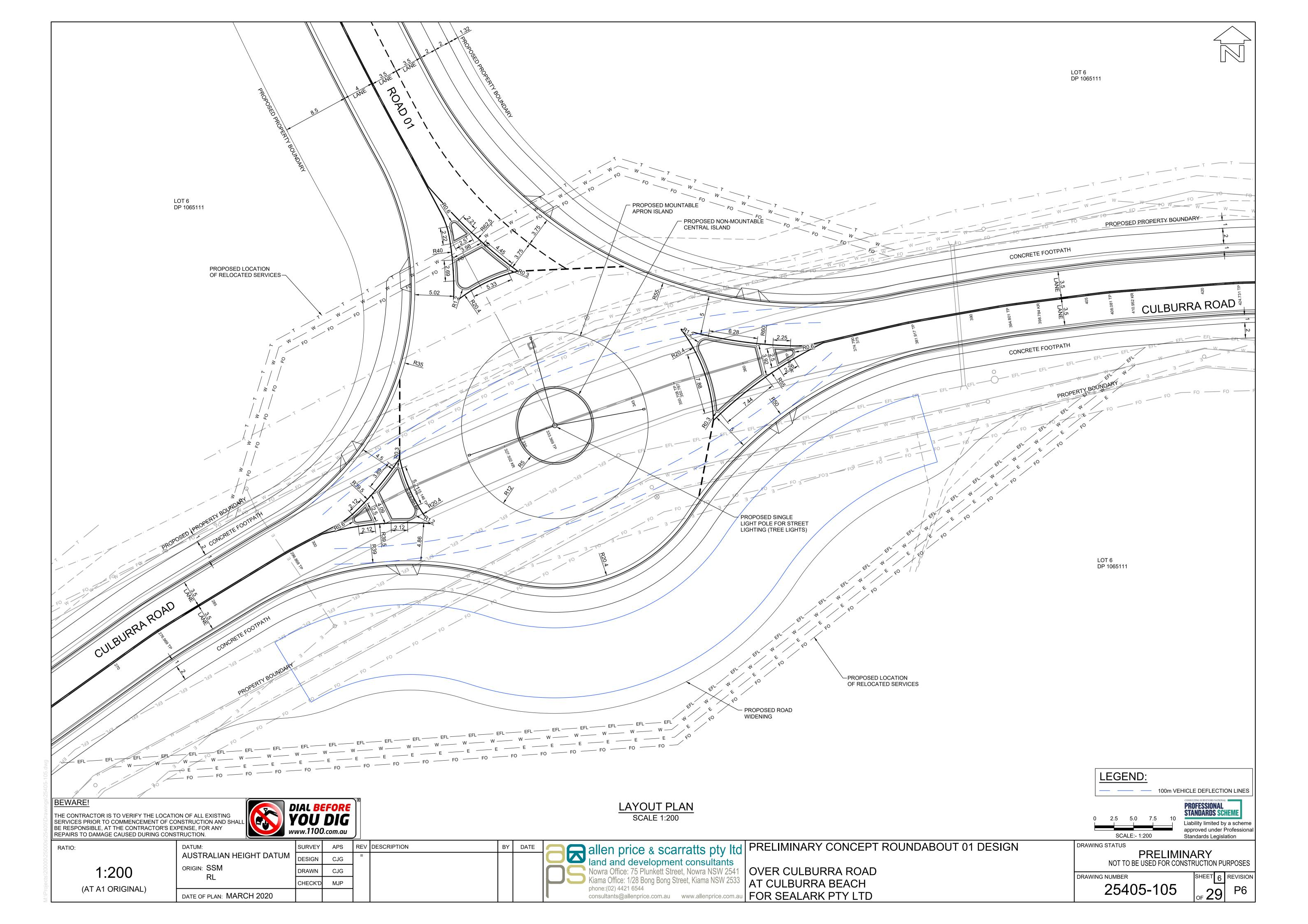
29

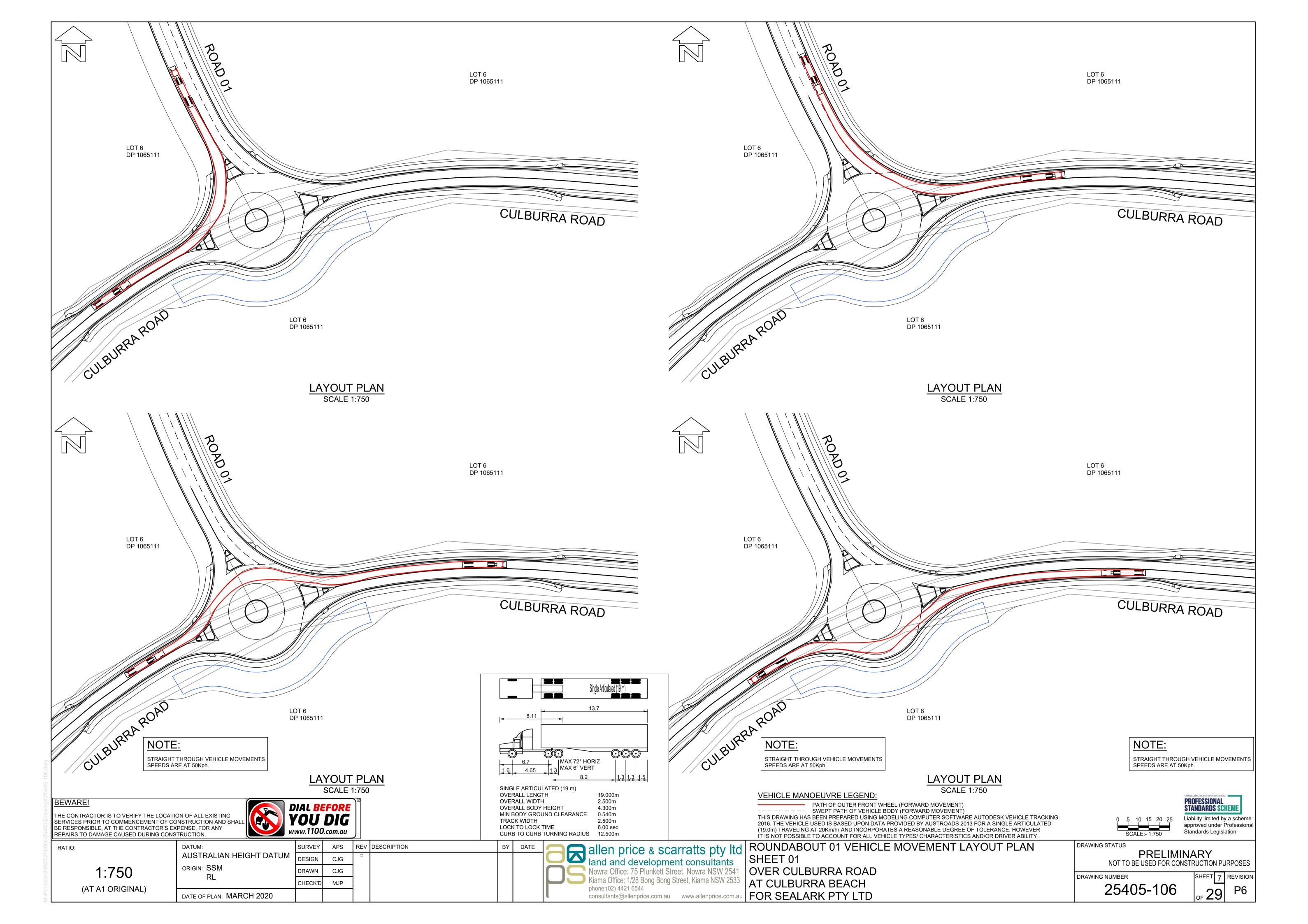


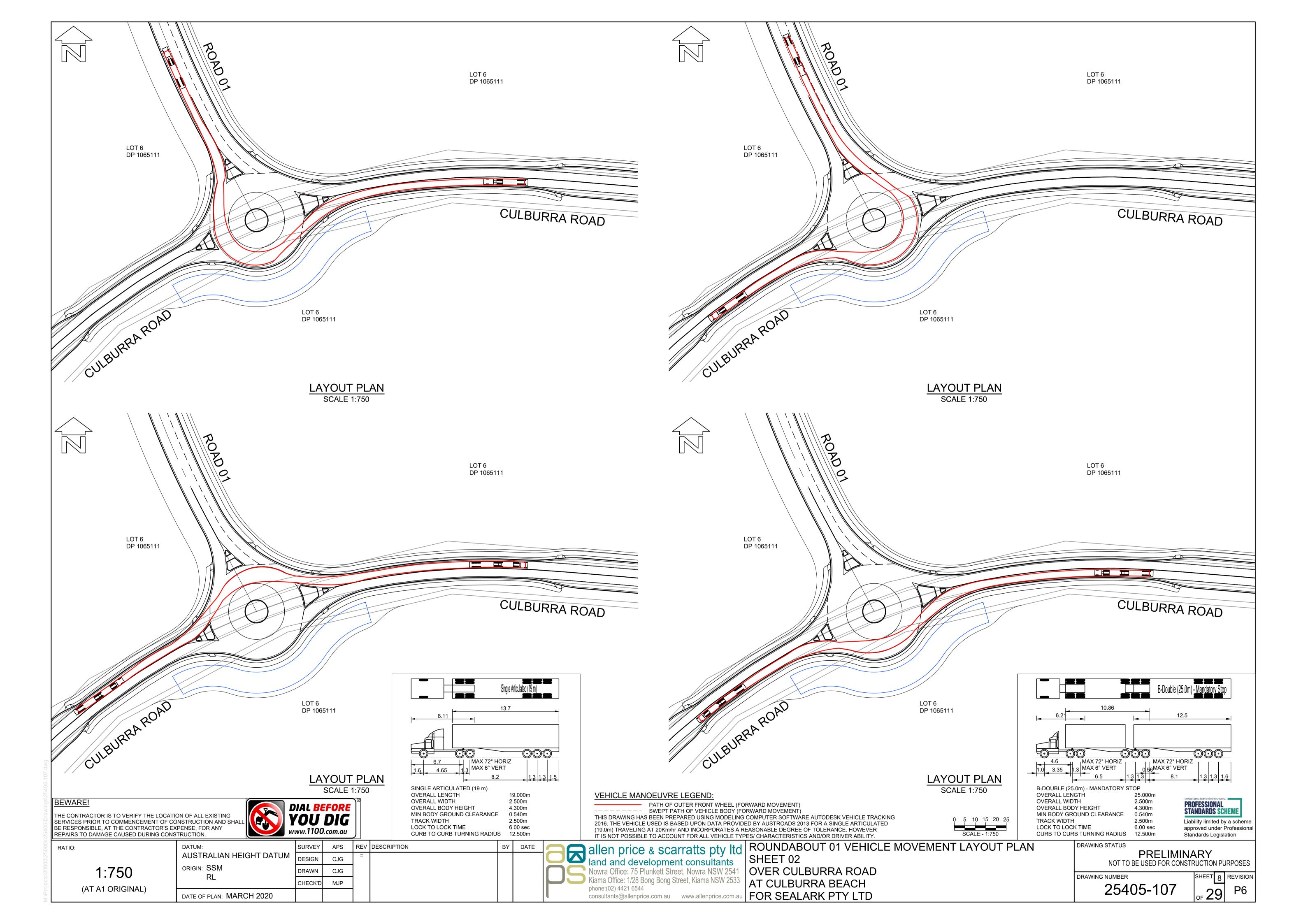


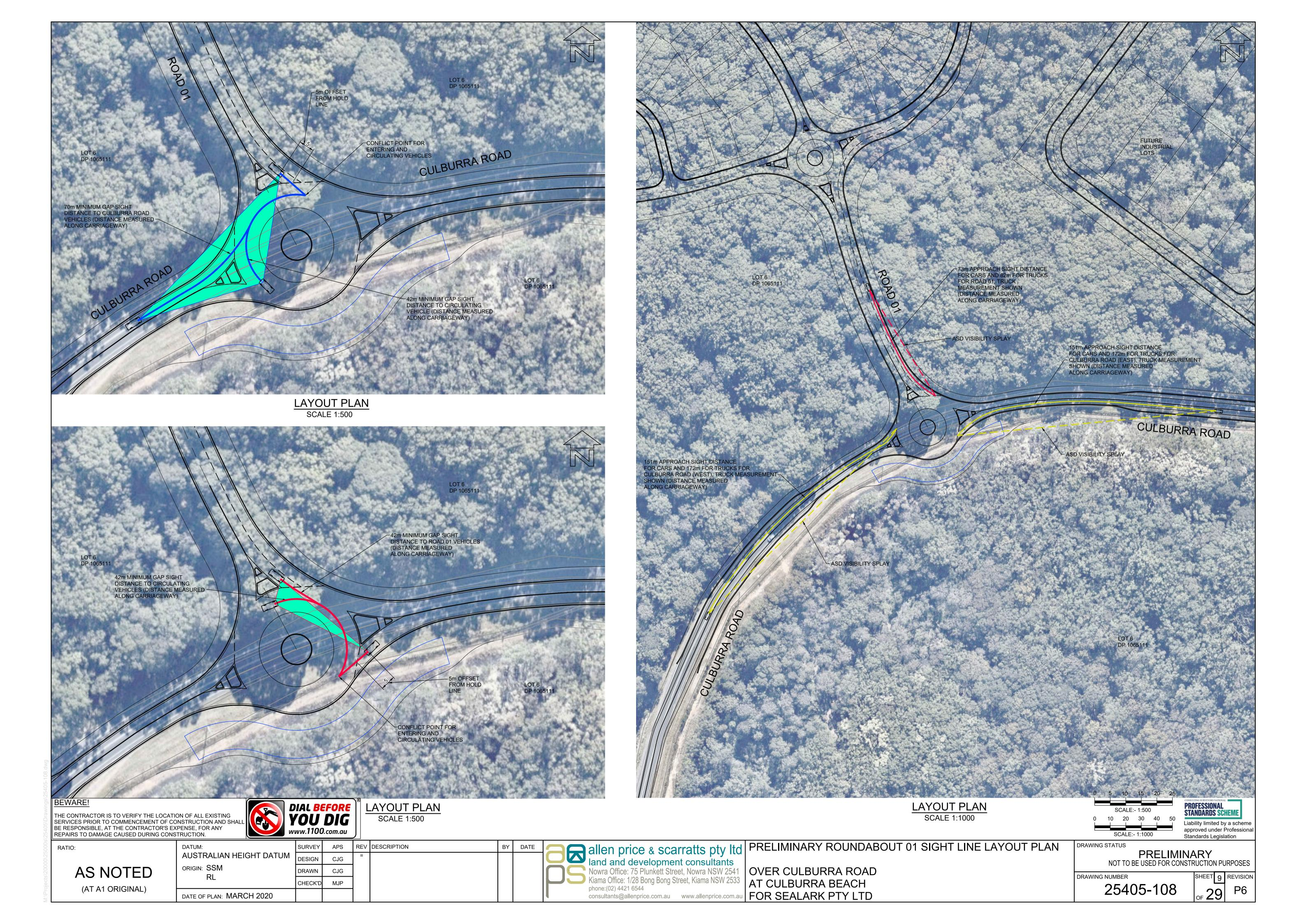


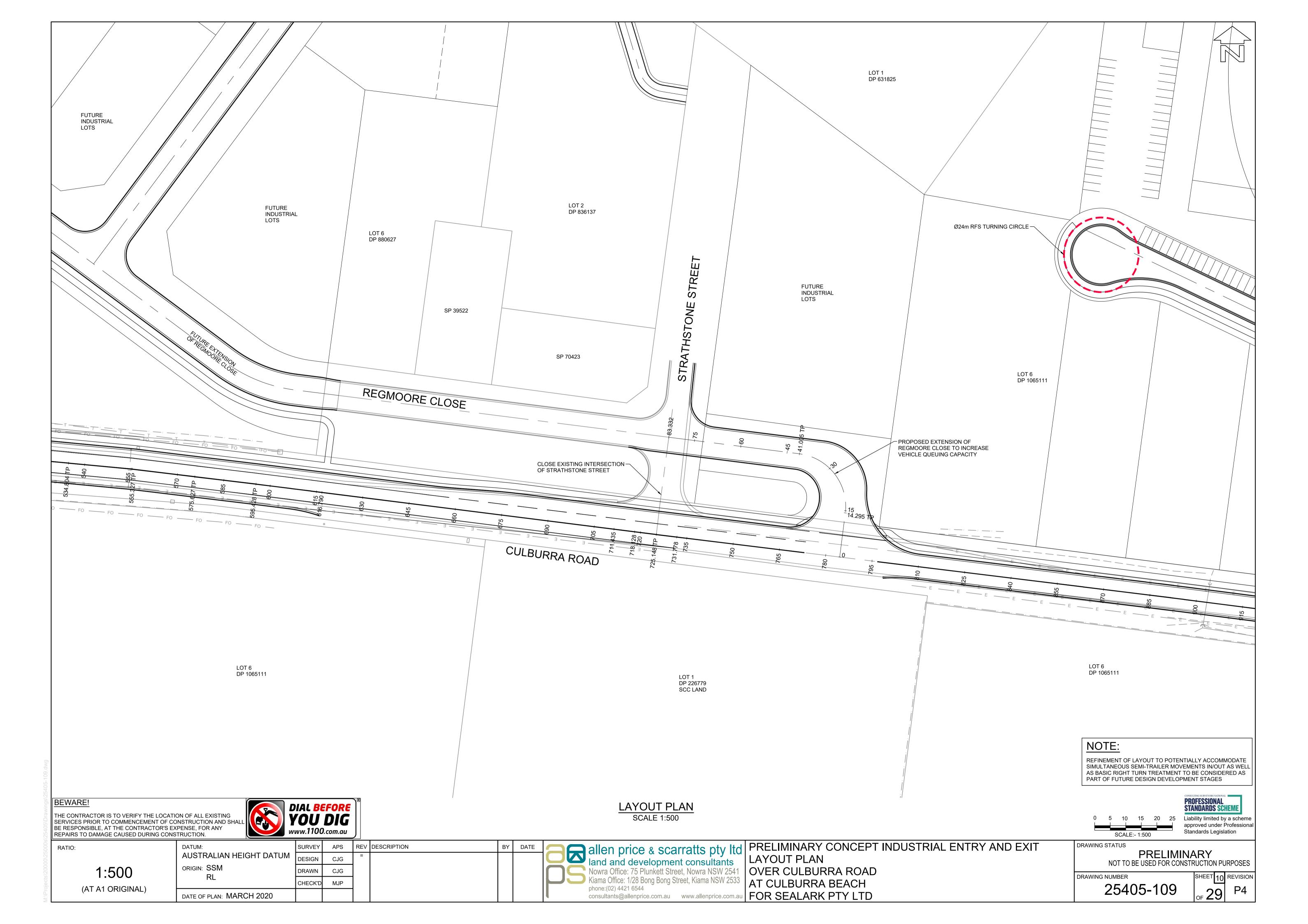


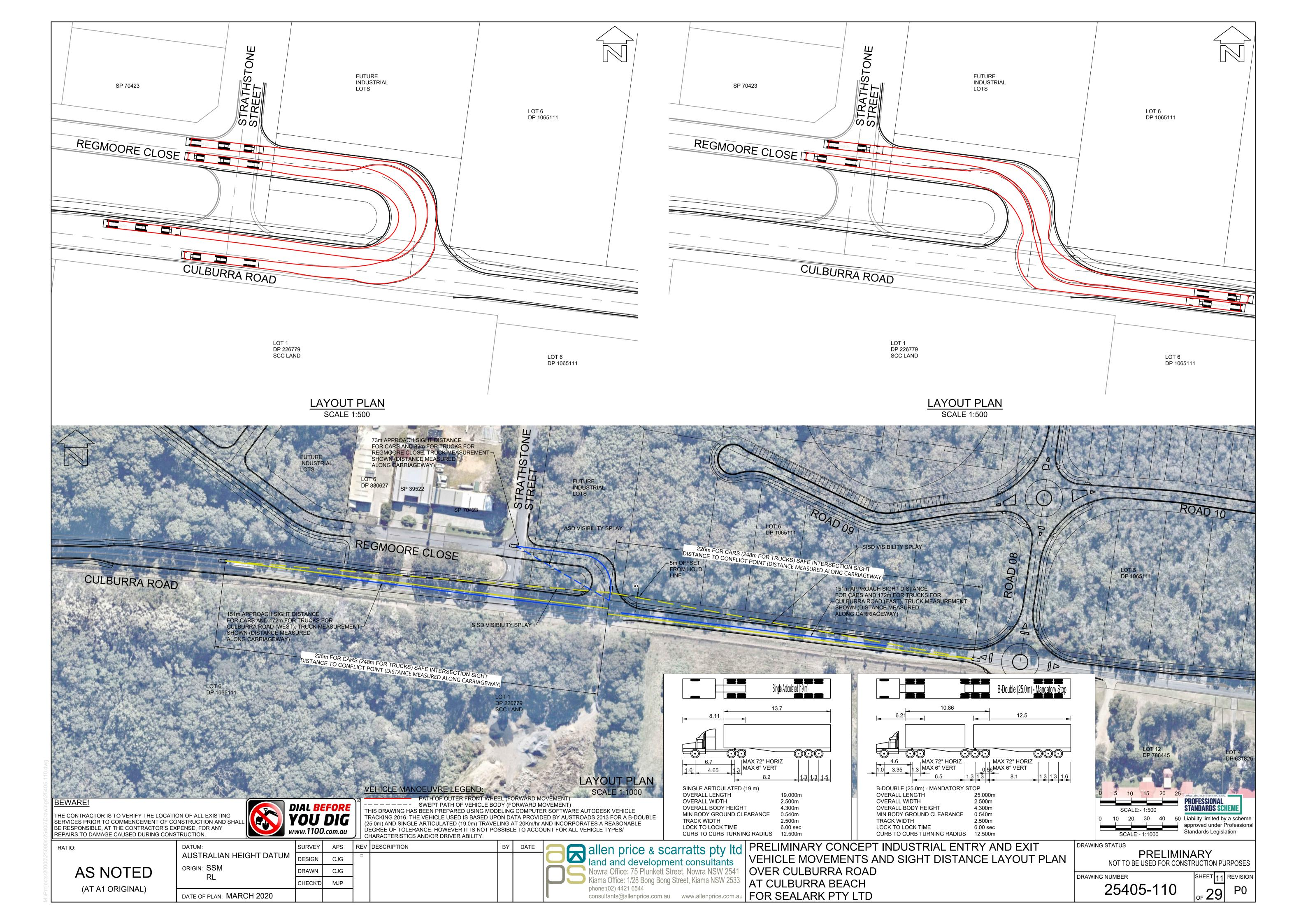


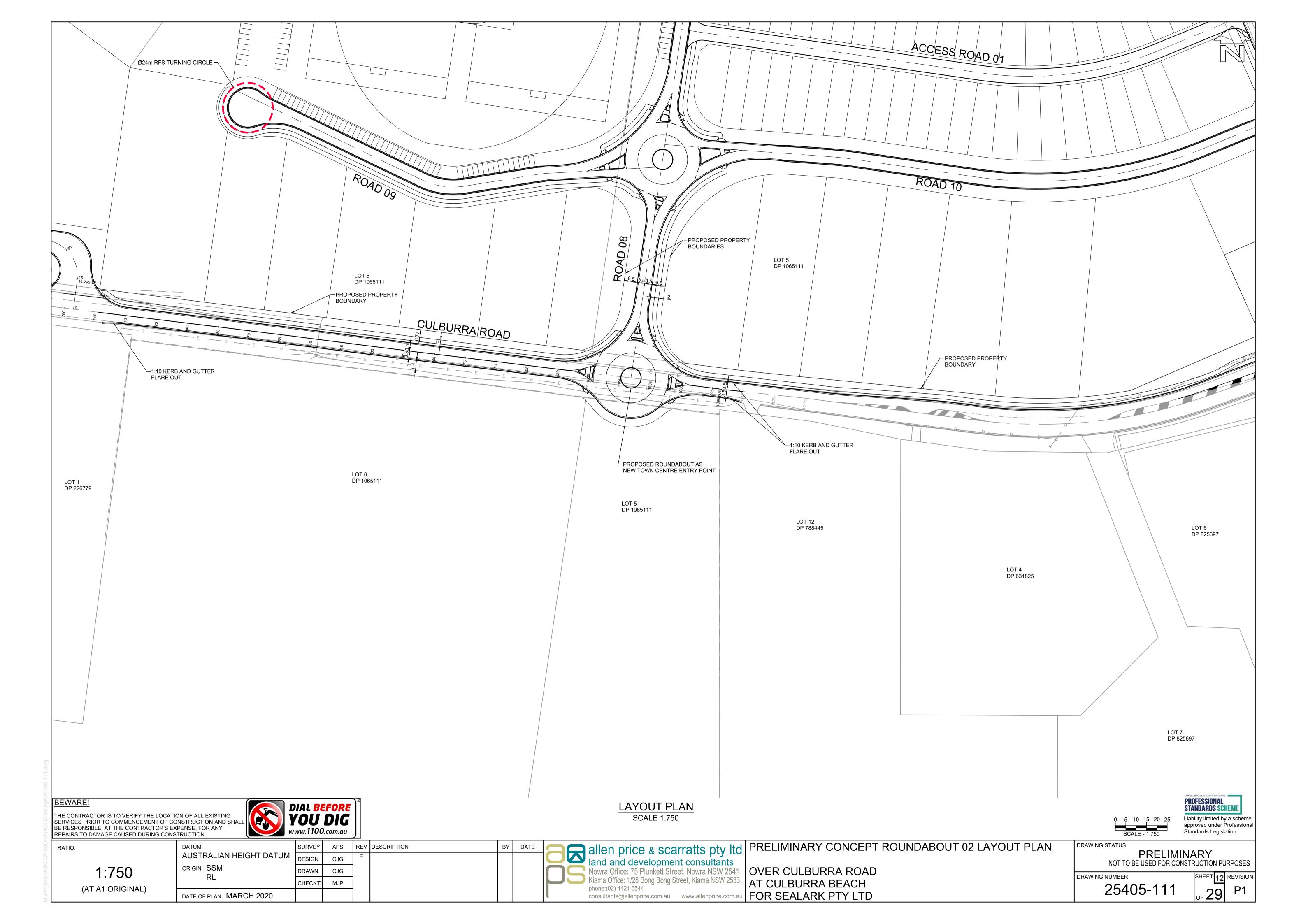


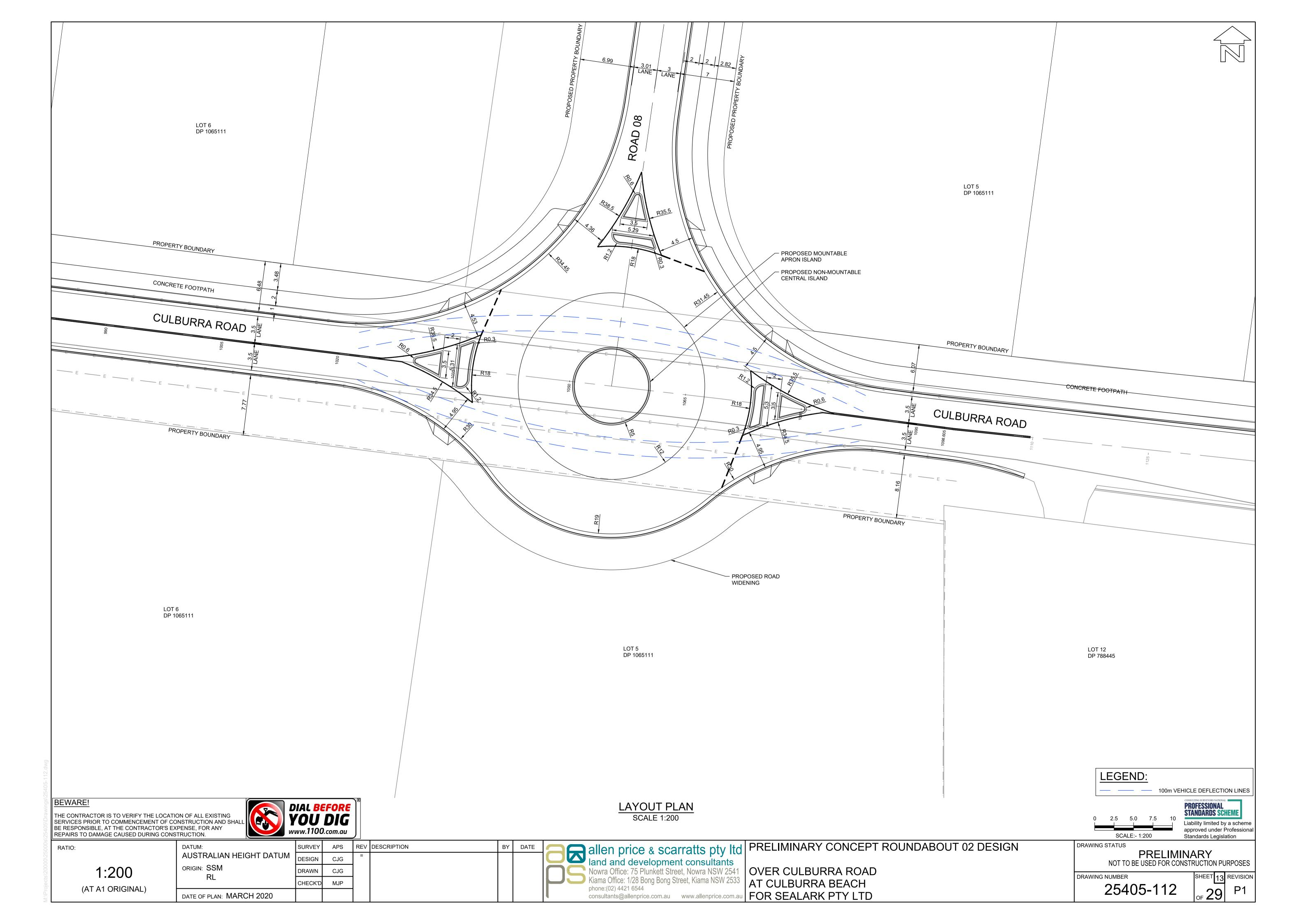


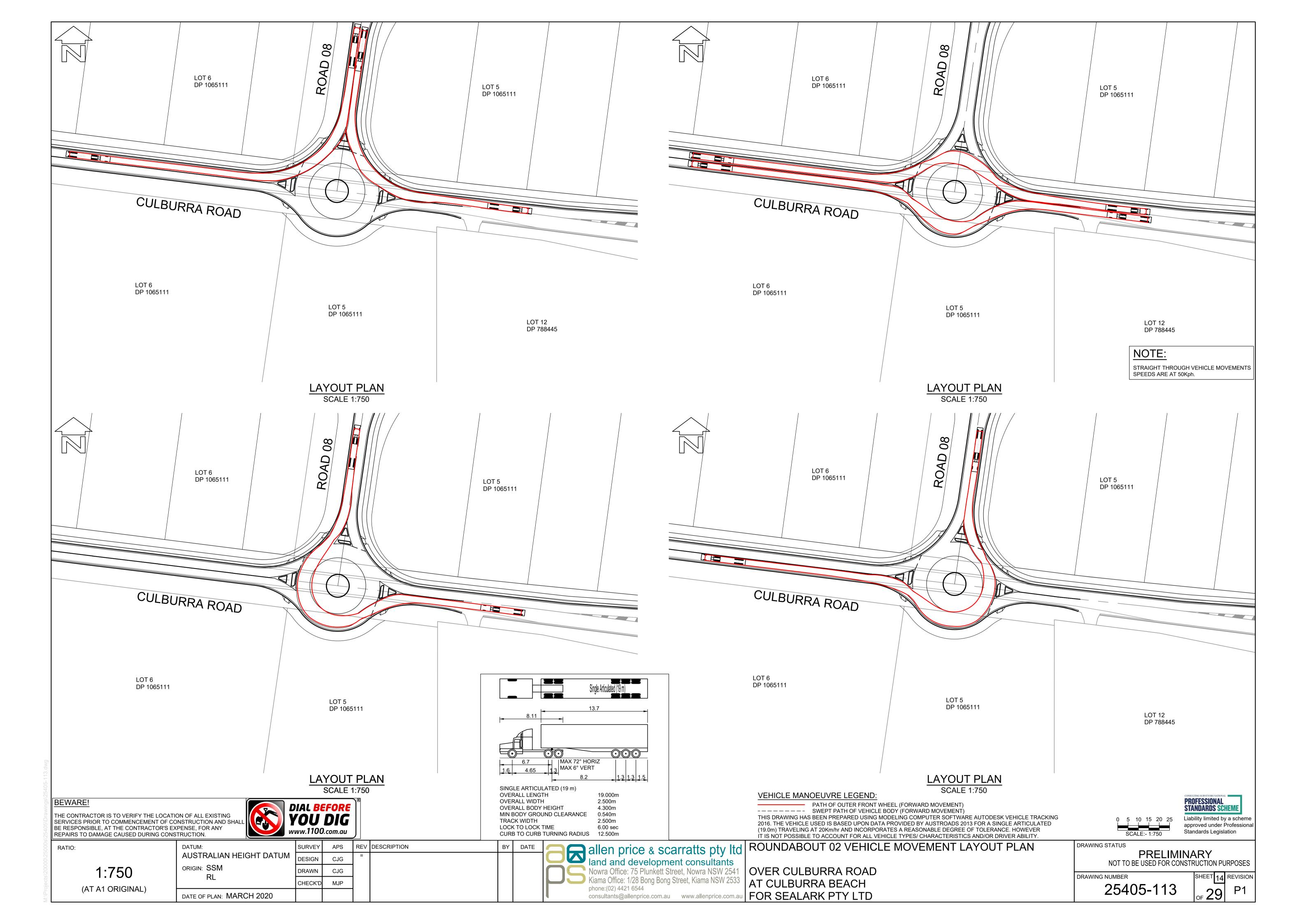


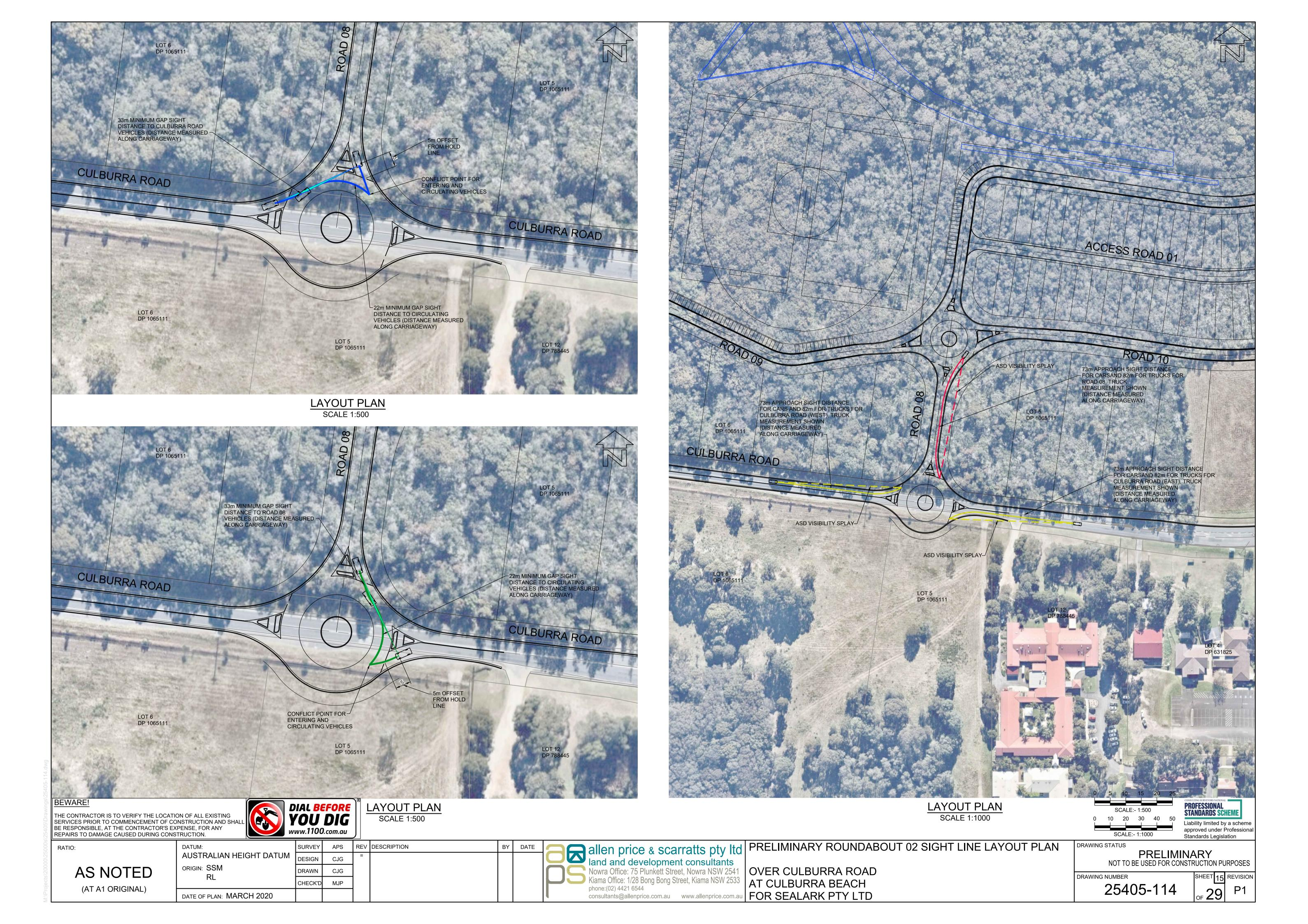


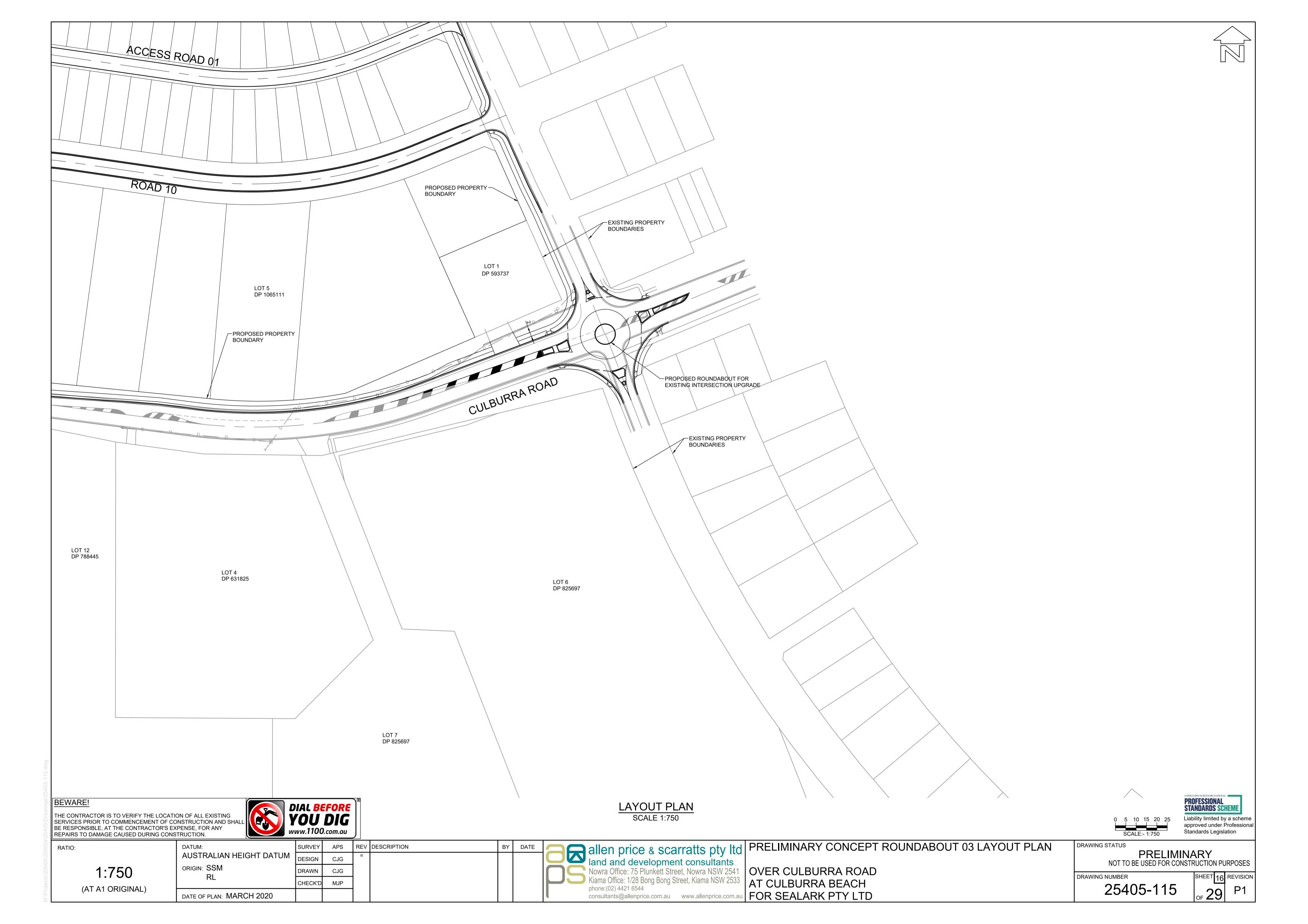


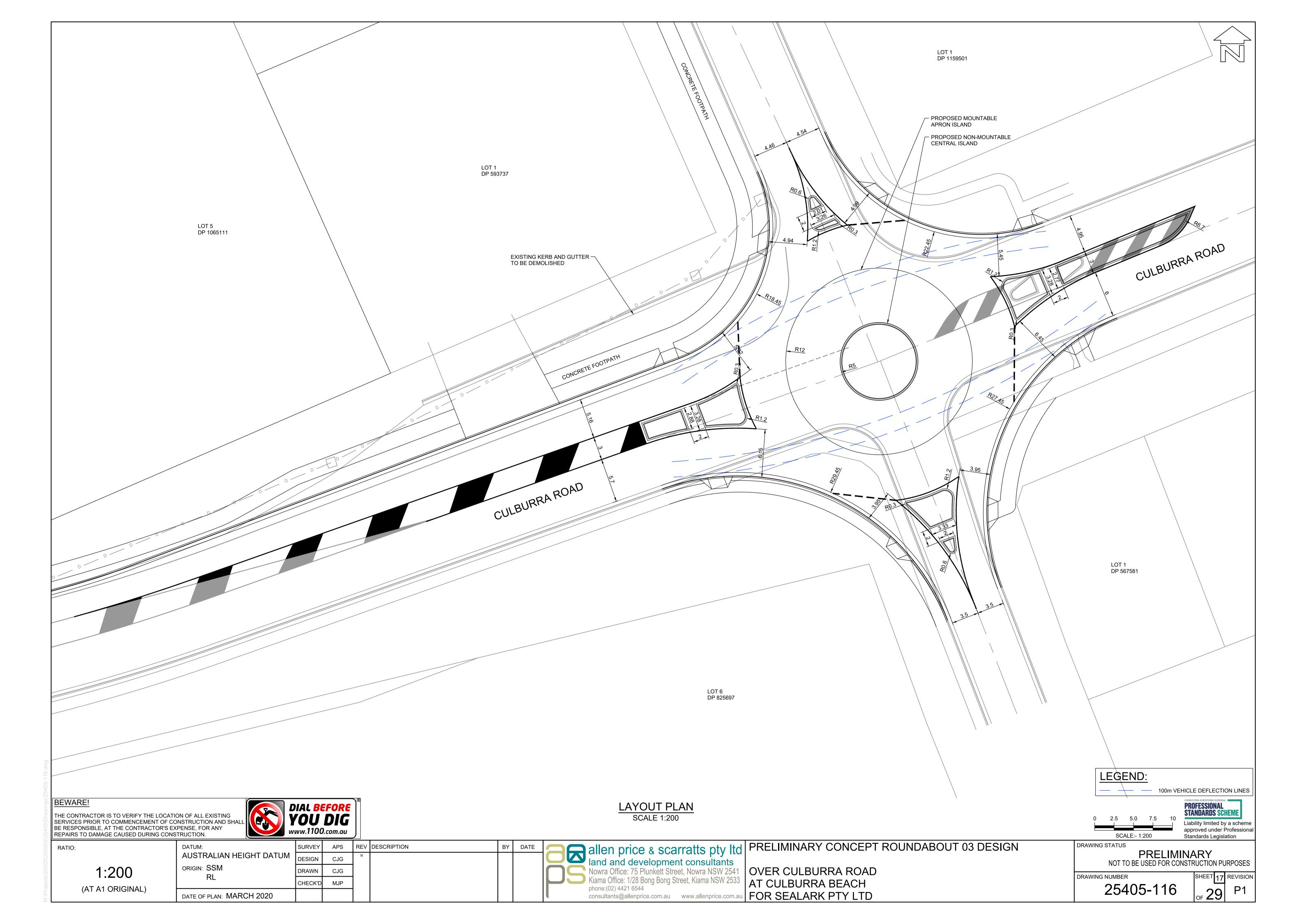


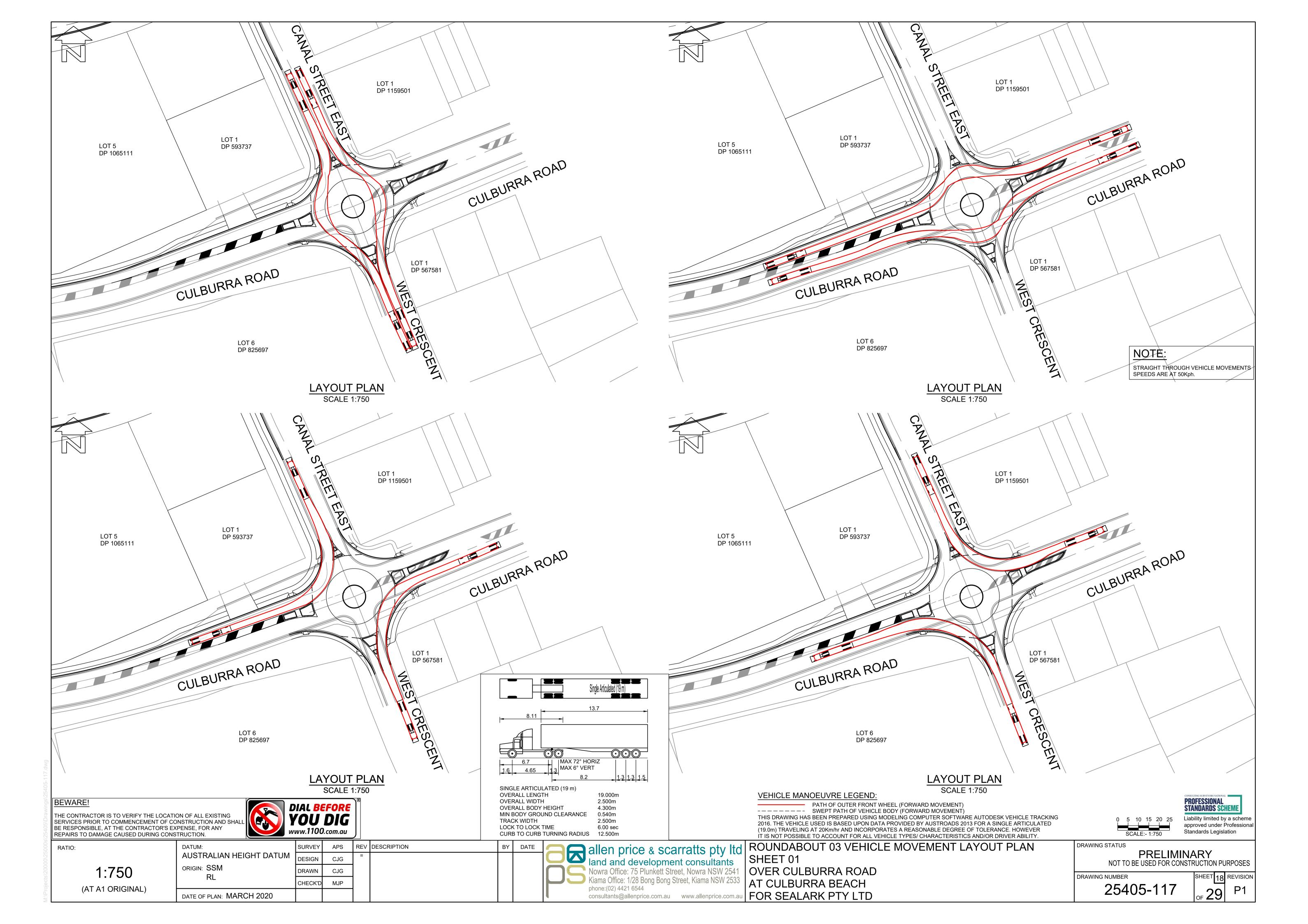


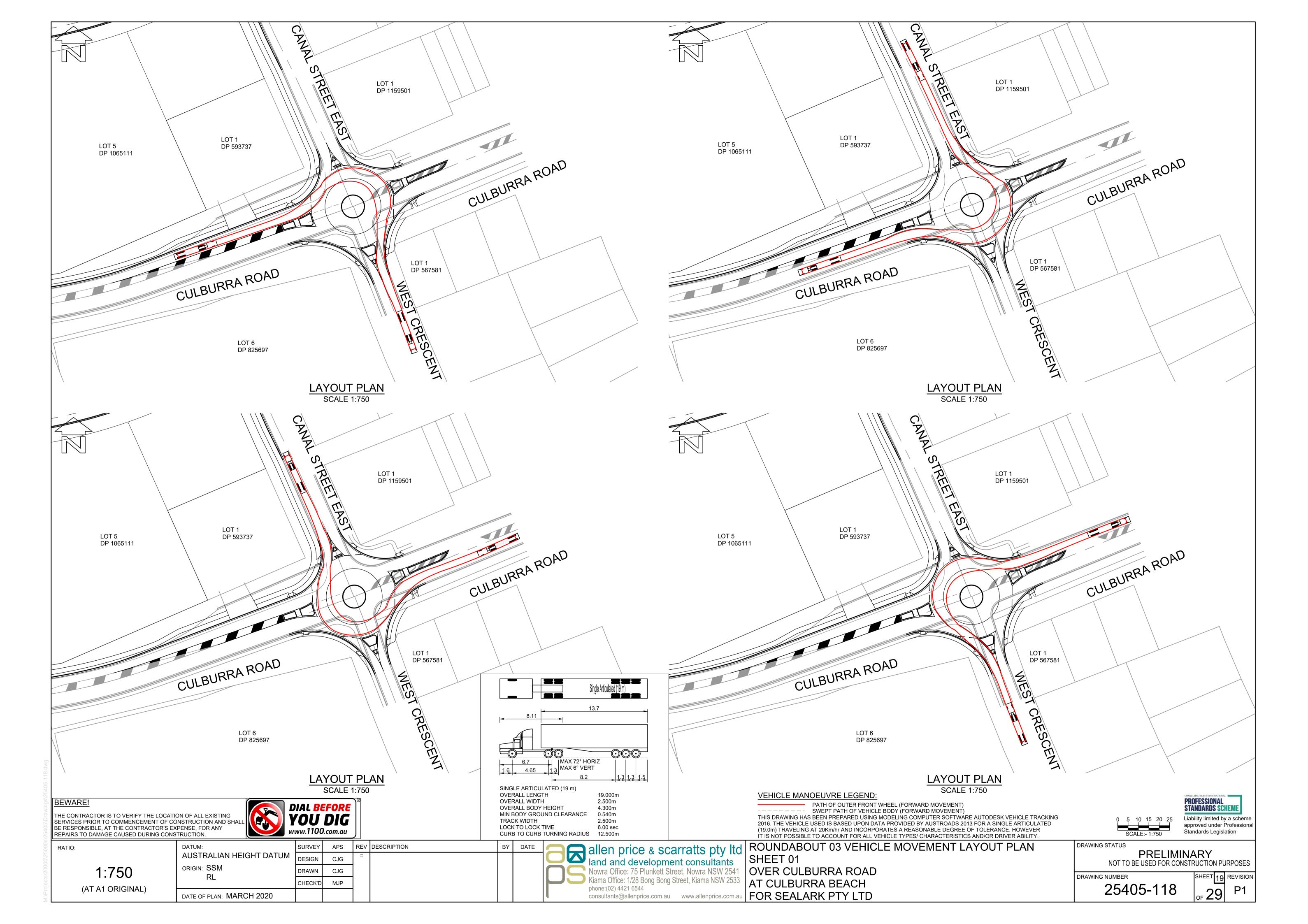


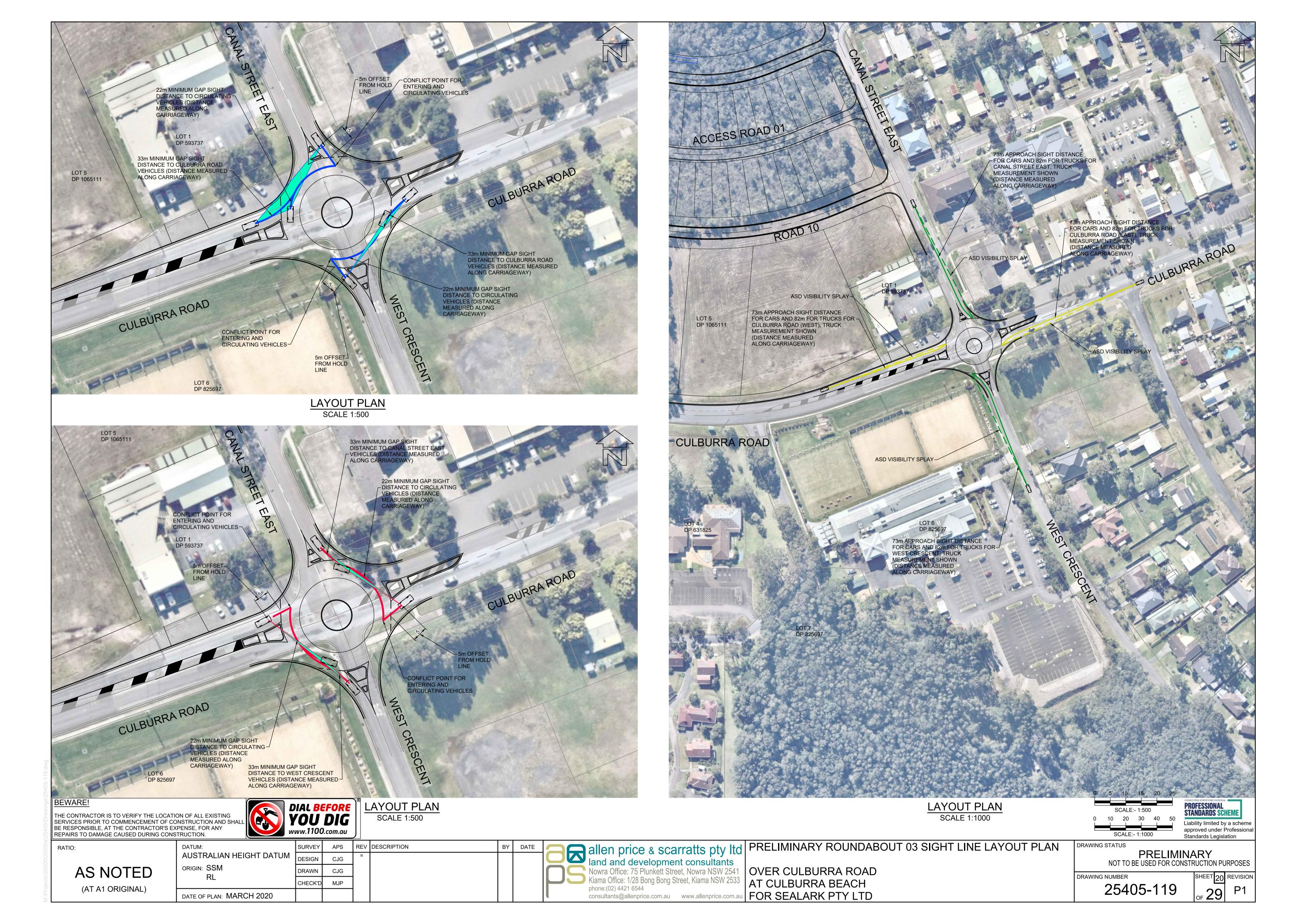


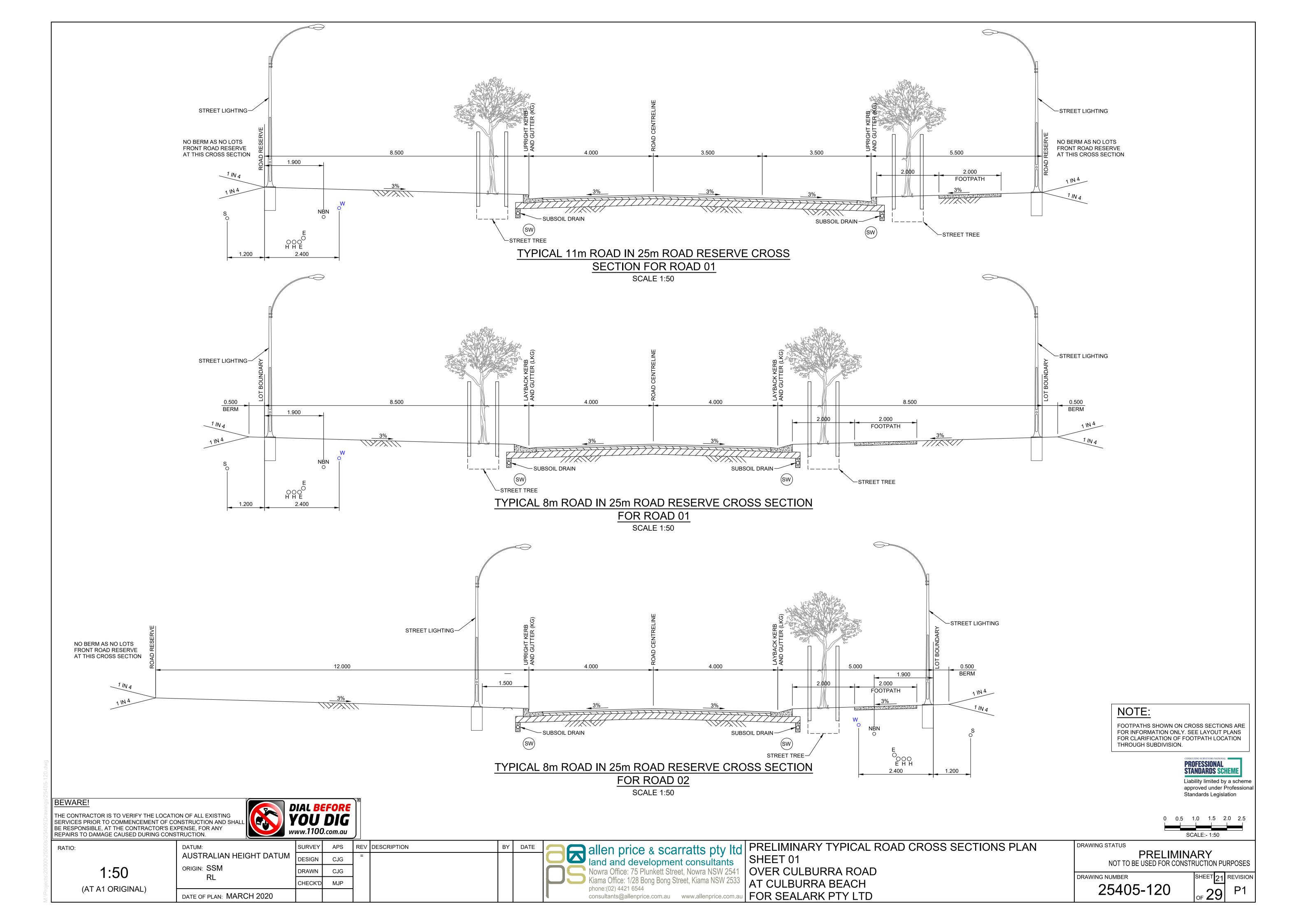


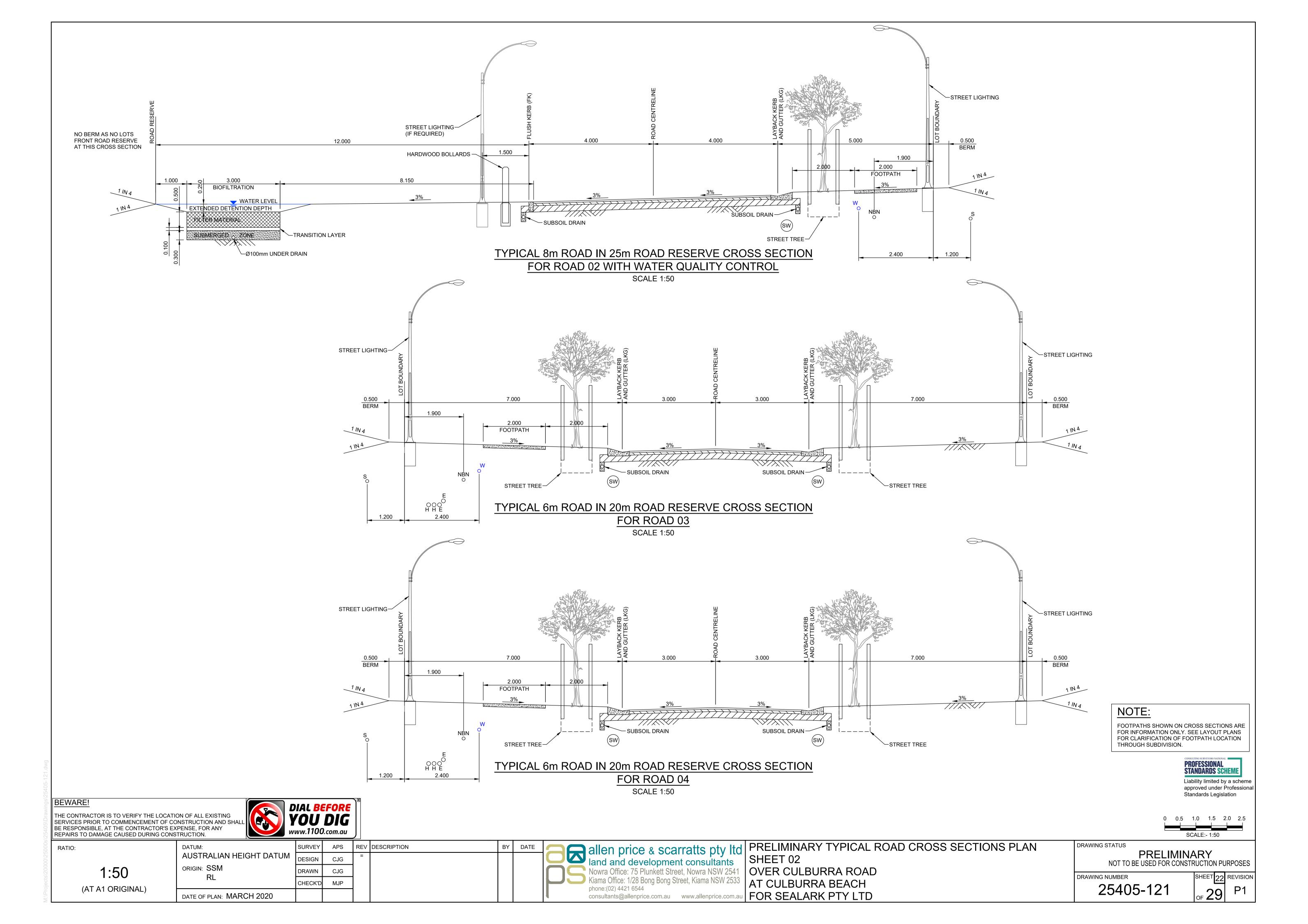


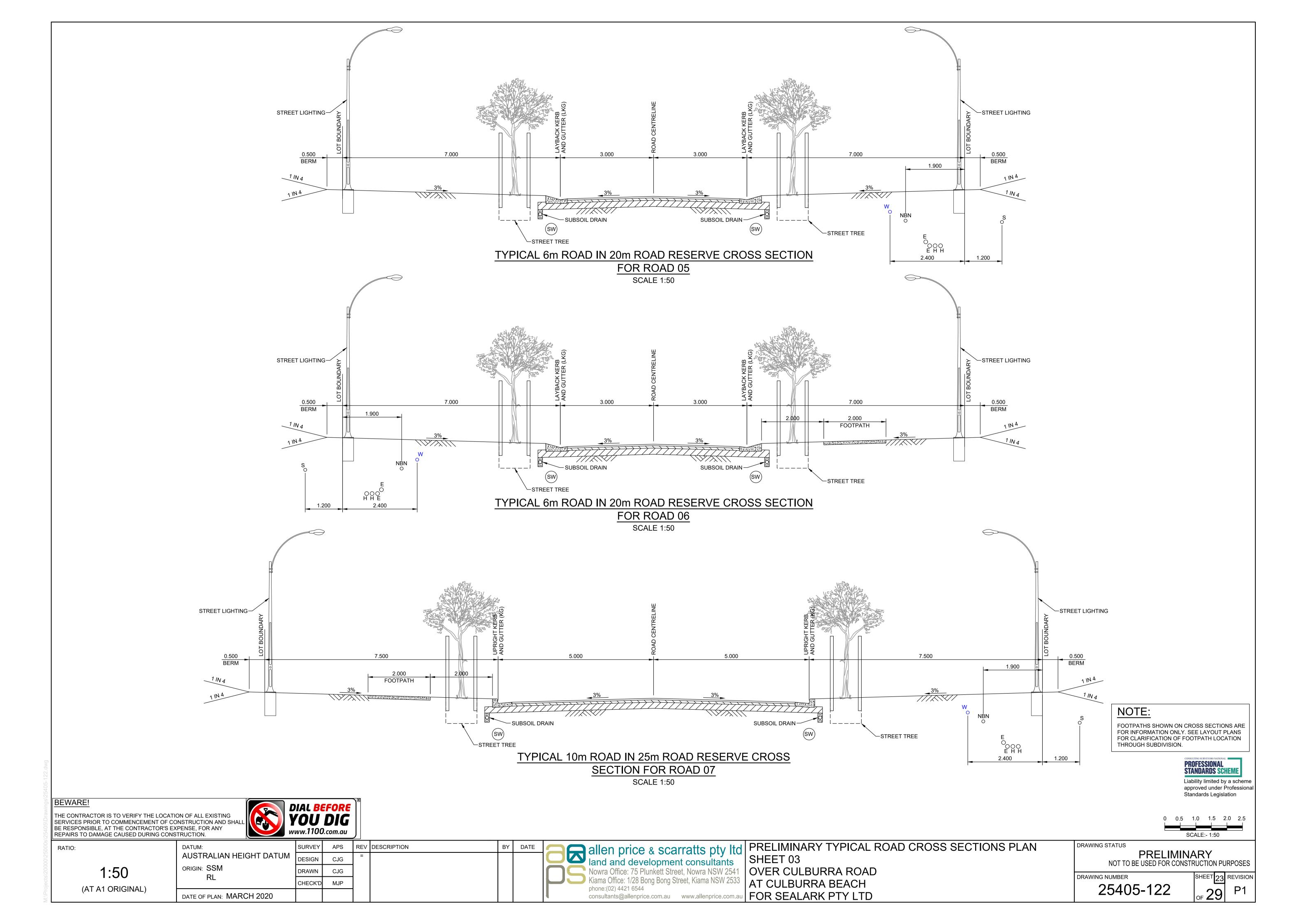


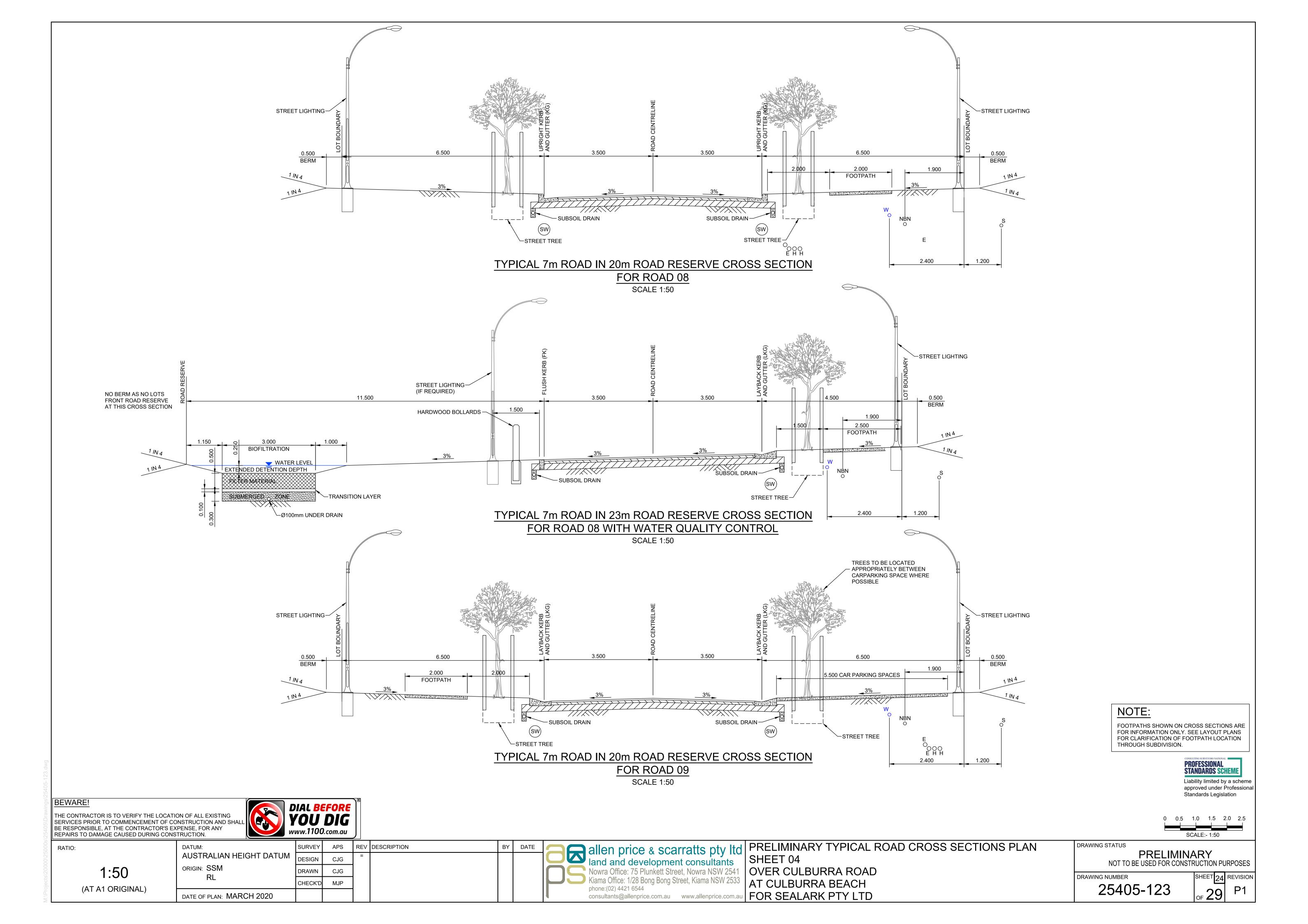


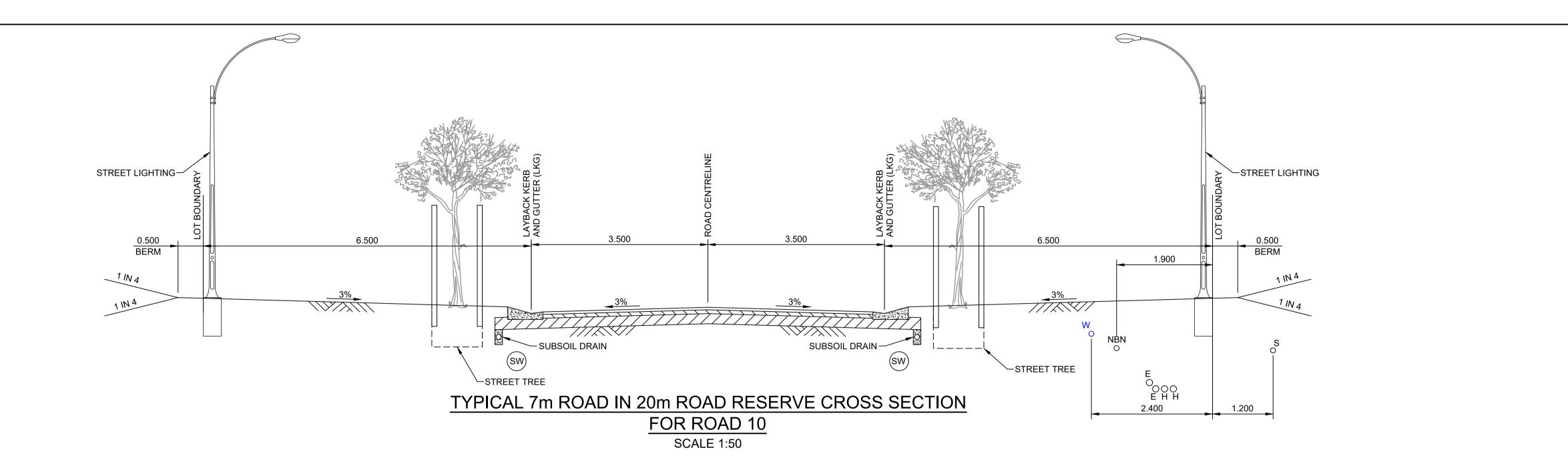


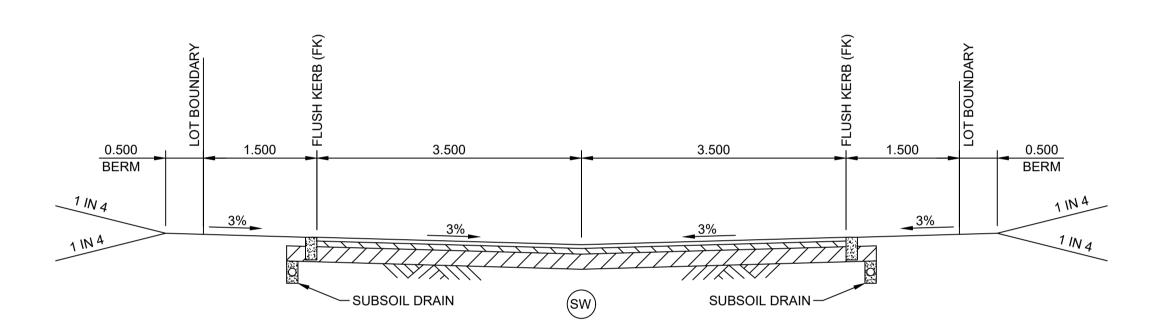




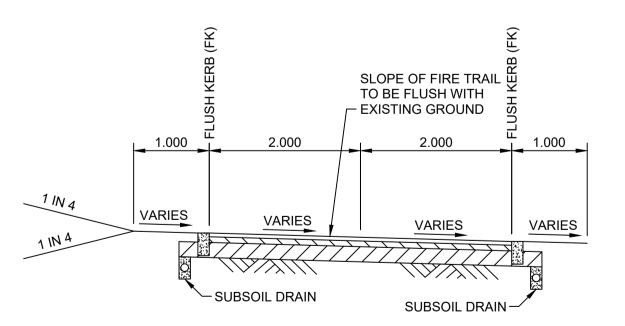








#### TYPICAL 7m ROAD IN 10m ROAD RESERVE CROSS SECTION FOR ACCESS ROAD 01 SCALE 1:50



### TYPICAL 4m FIRE TRAIL PRIVATE PROPERTY/PUBLIC RESERVE CROSS SECTION FOR EMERGENCY EGRESS ROUTE 01 AND 02 SCALE 1:50

## NOTE:

FOOTPATHS SHOWN ON CROSS SECTIONS ARE FOR INFORMATION ONLY. SEE LAYOUT PLANS FOR CLARIFICATION OF FOOTPATH LOCATION THROUGH SUBDIVISION.



#### Liability limited by a scheme approved under Professional Standards Legislation

0 0.5 1.0 1.5 2.0 2.5 SCALE:- 1:50

1:50

(AT A1 ORIGINAL)

BEWARE!

THE CONTRACTOR IS TO VERIFY THE LOCATION OF ALL EXISTING SERVICES PRIOR TO COMMENCEMENT OF CONSTRUCTION AND SHALL BE RESPONSIBLE, AT THE CONTRACTOR'S EXPENSE, FOR ANY REPAIRS TO DAMAGE CAUSED DURING CONSTRUCTION.



DATUM:	SURVEY	APS	REV	DESCRIPTION
AUSTRALIAN HEIGHT DATUM	DESIGN	CJG	=	
ORIGIN: SSM	DRAWN	CJG		
RL	CHECK'D	MJP		
				1

DATE OF PLAN: MARCH 2020



j	PRELIMINARY TYPICAL ROAD CROSS SECTIONS PLAN
	SHEET 05
1	OVER CULBURRA ROAD
33	OVER CULBURRA ROAD AT CULBURRA BEACH FOR SEALARK PTY LTD
.au	FOR SEALARK PTY LTD

RAWING STATUS	
NOT TO E	PRELIMINARY BE USED FOR CONSTRUCTION PURPO

DRAWING NUMBER 25405-124 OF 29

