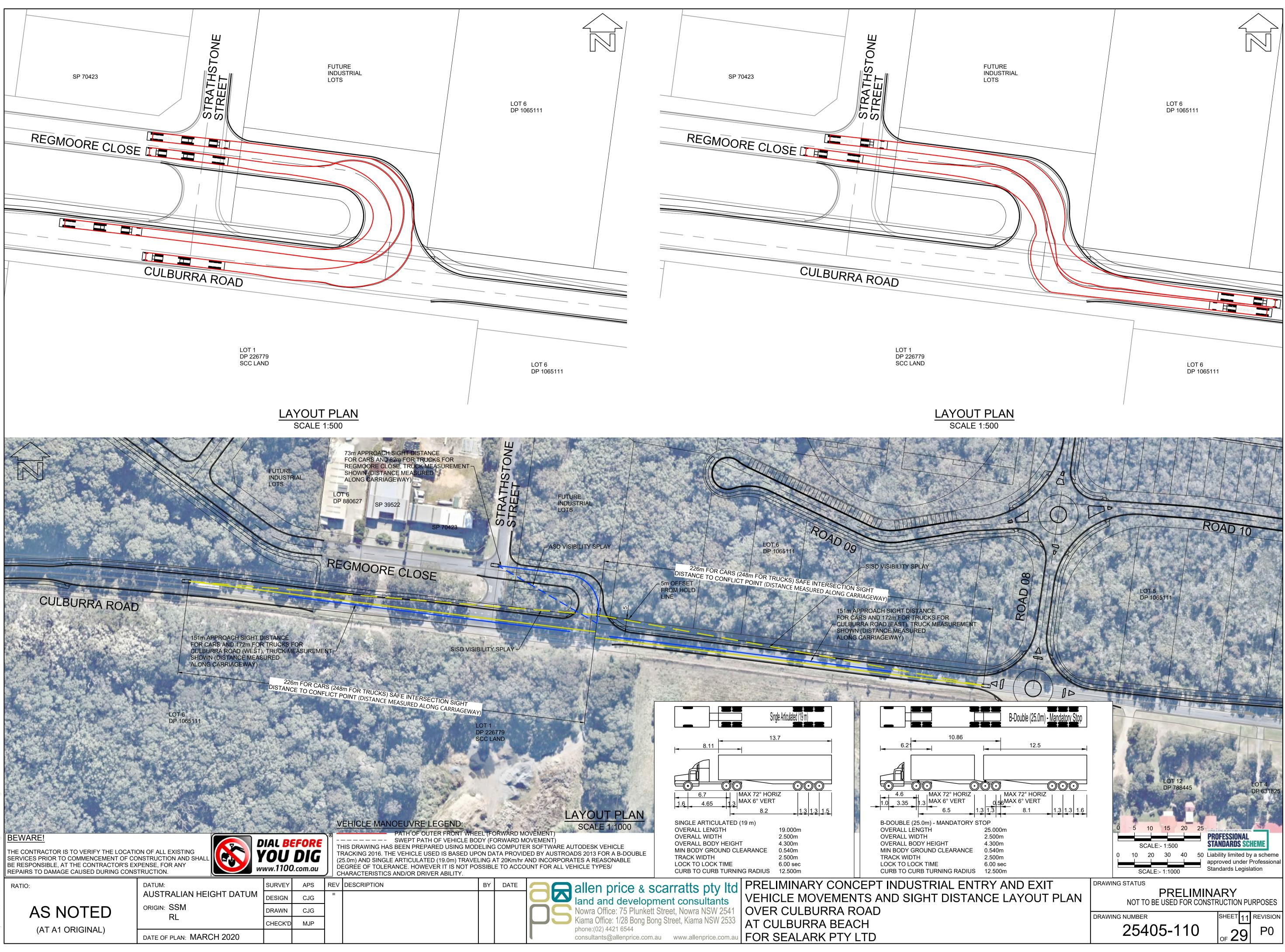
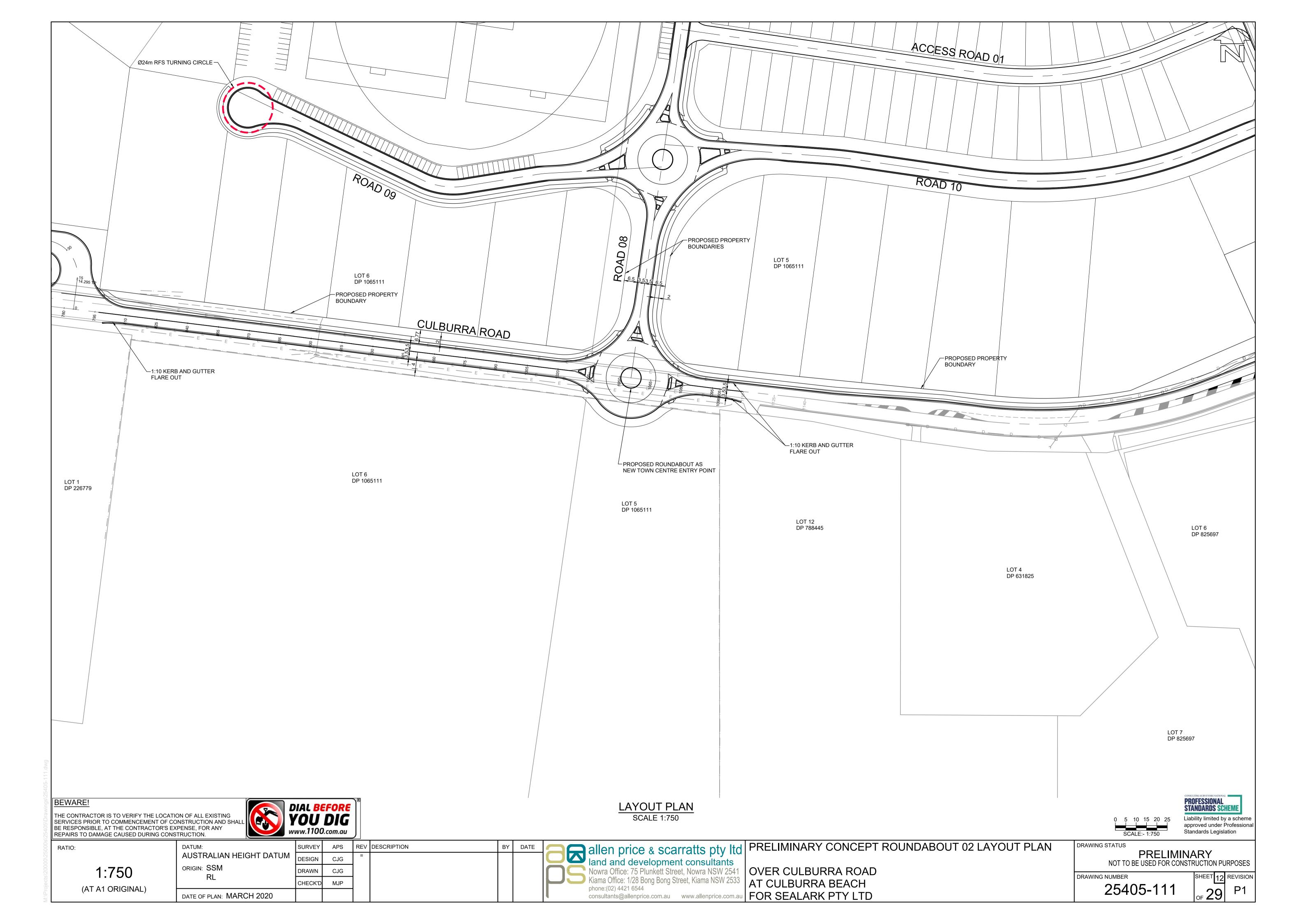
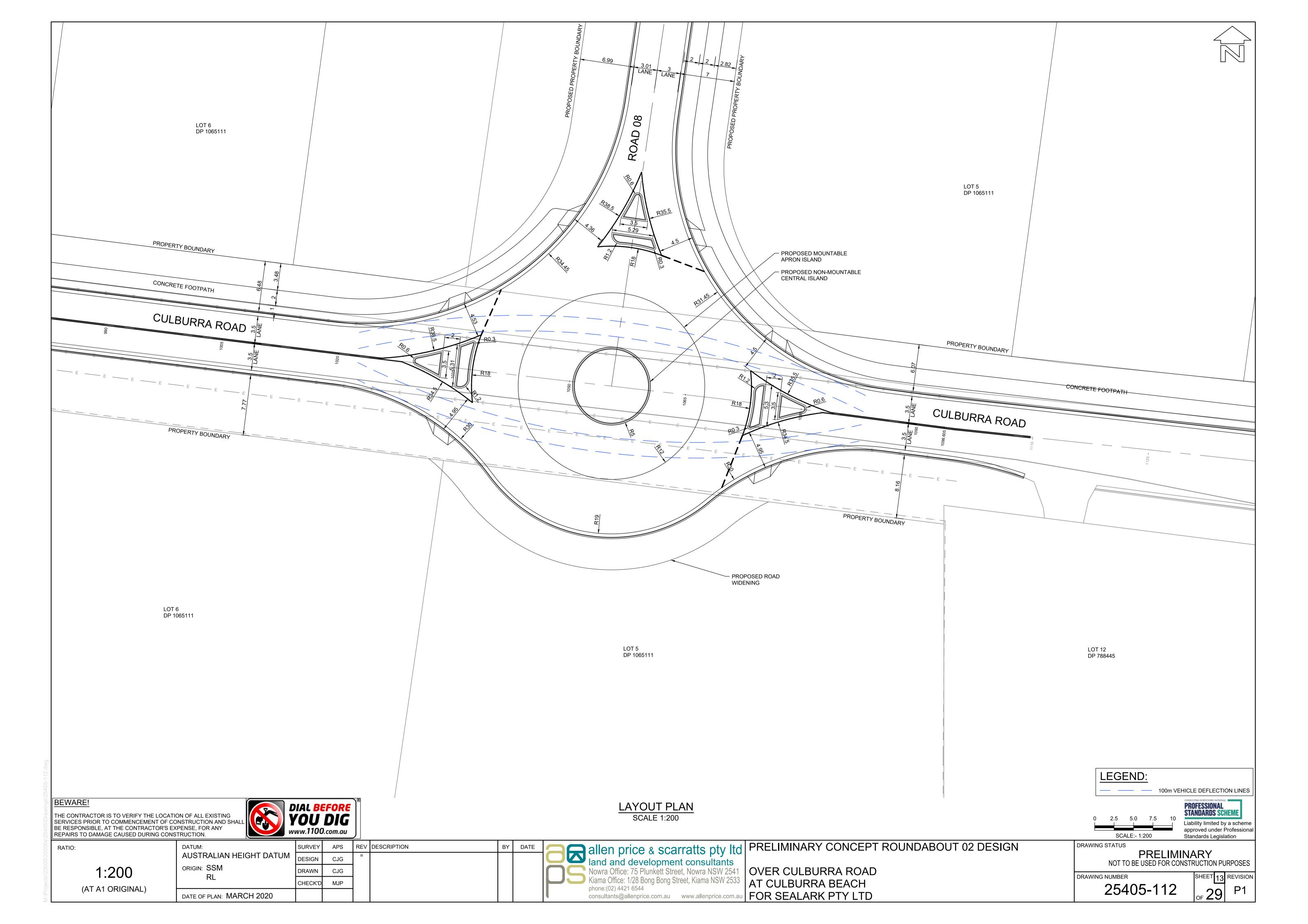
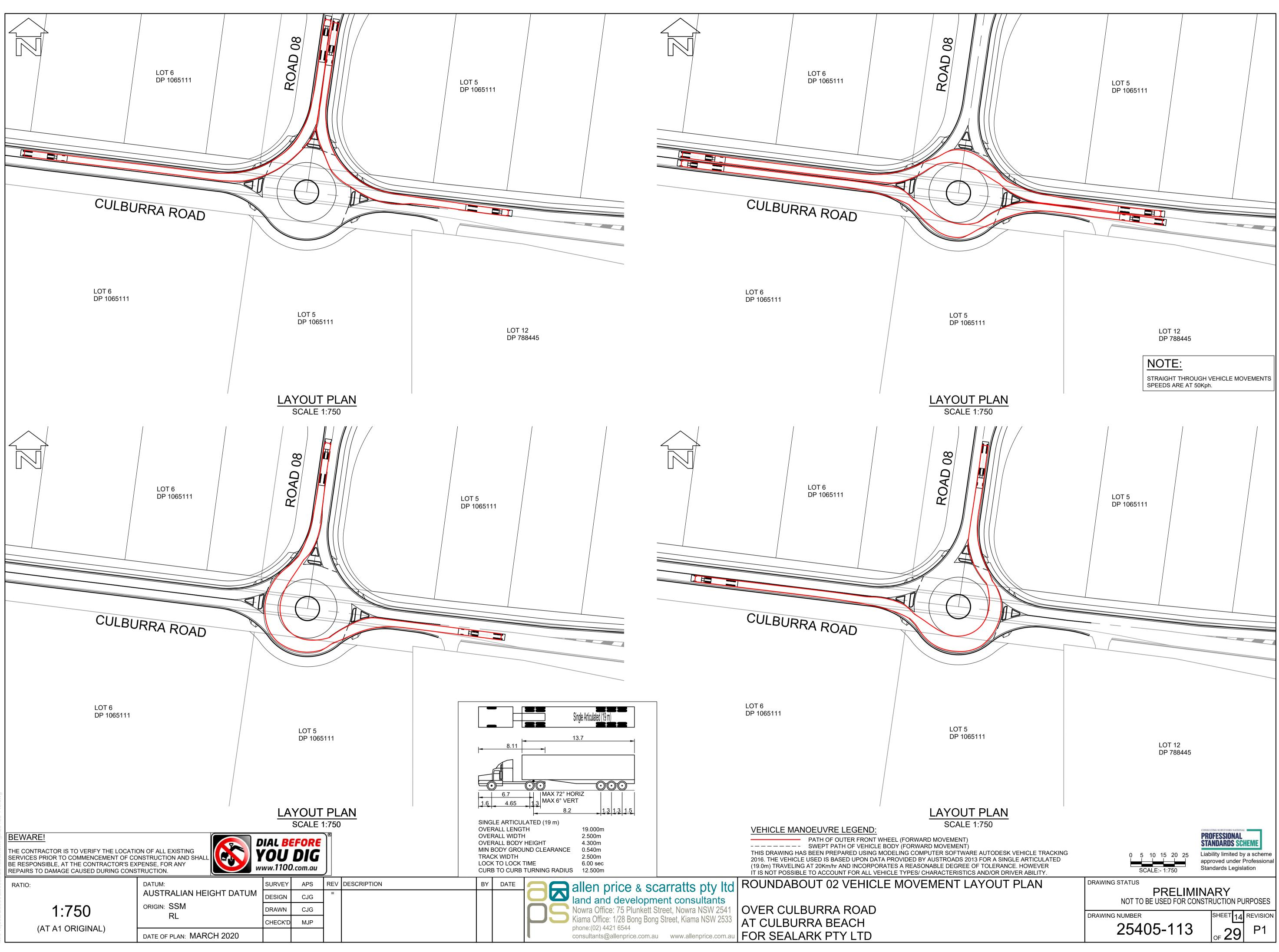


ects\20000\25000s\25405\Drawings\25405-10







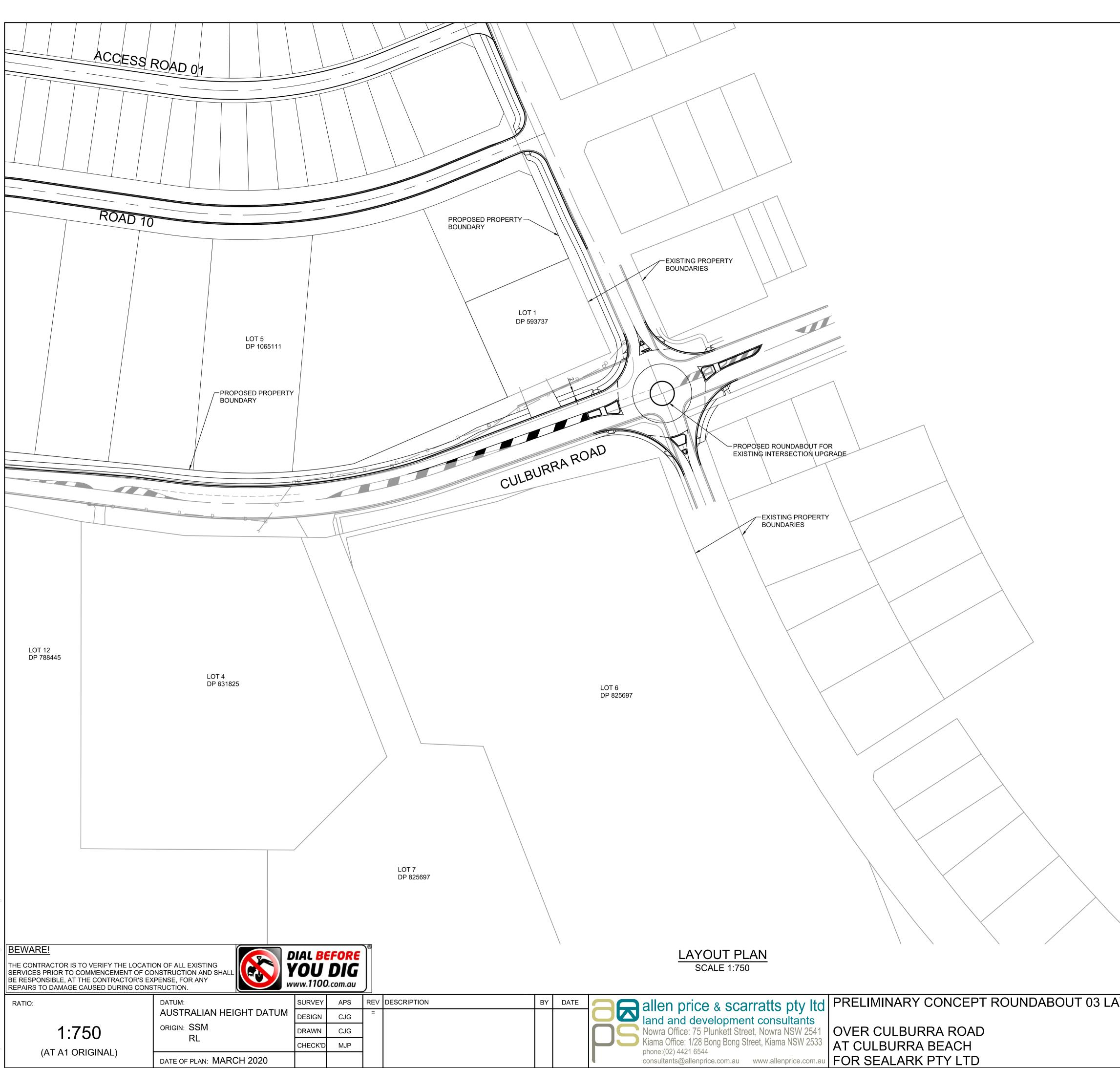


ects/20000/25000s/25405/Drawings/25405-



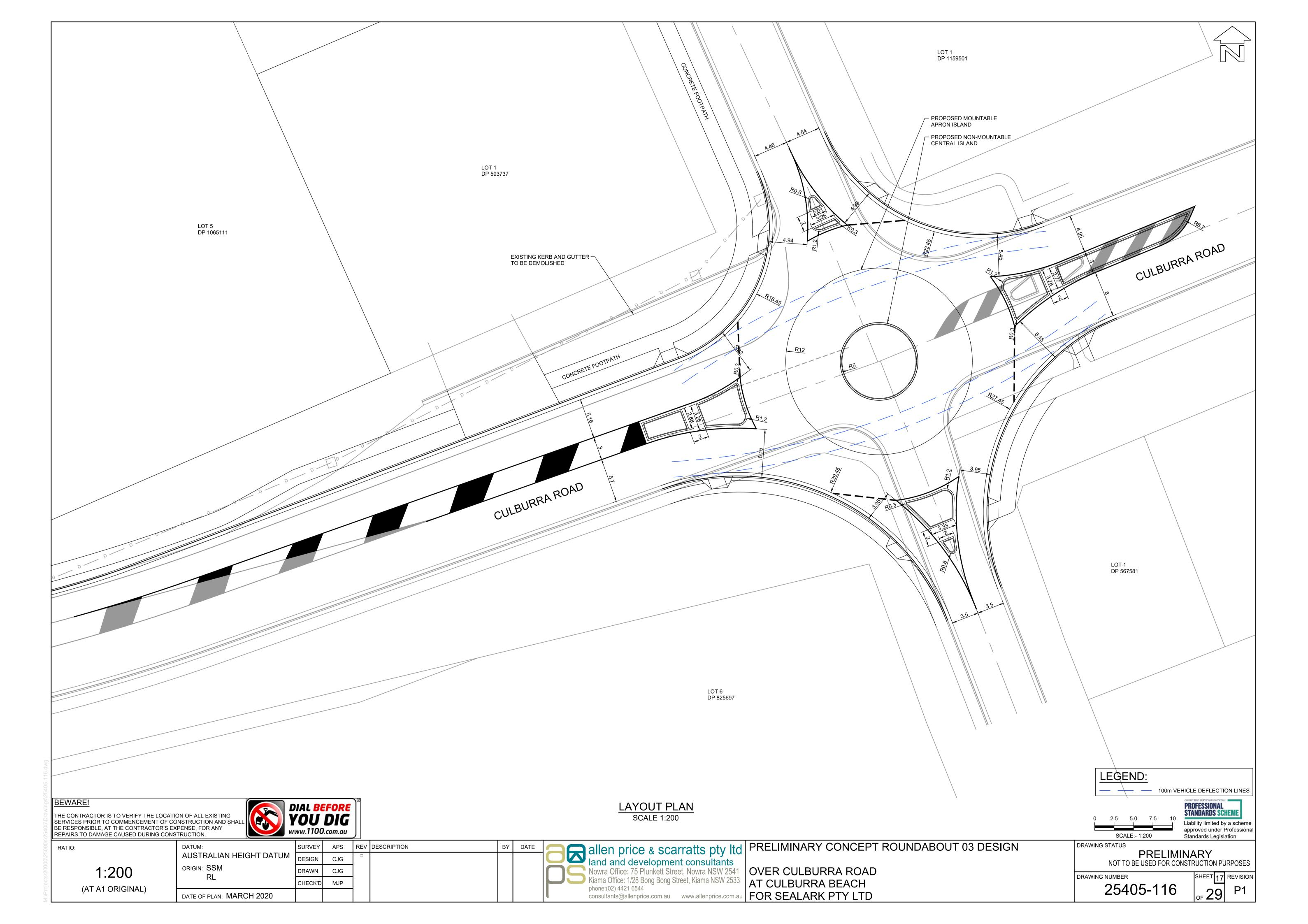


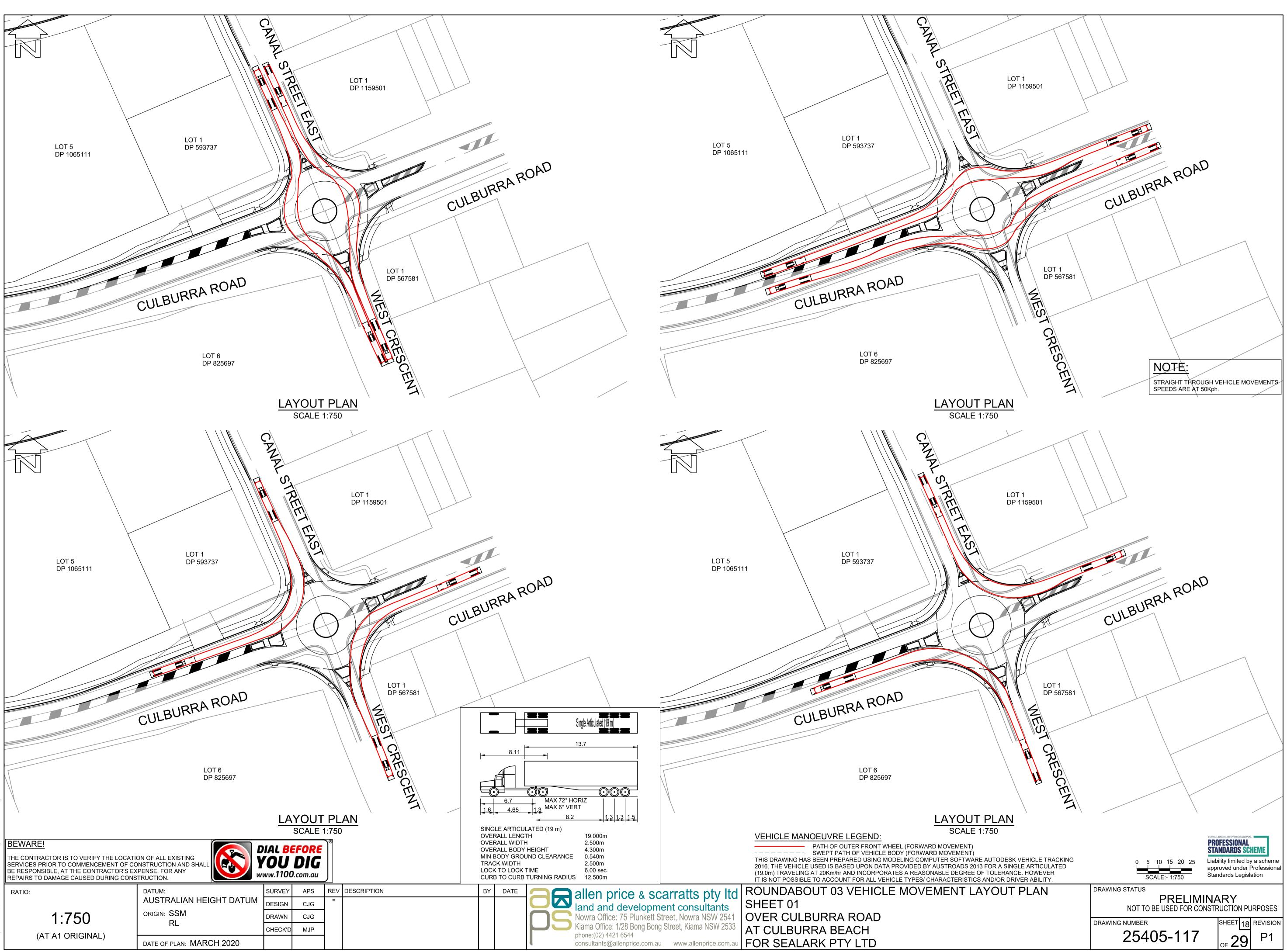
Allen price & scarratts pty ltd land and development consultants Nowra Office: 75 Plunkett Street, Nowra NSW 2541 Kiama Office: 1/28 Bong Bong Street, Kiama NSW 2533 phone:(02) 4421 6544 consultants@allenprice.com.au www.allenprice.com.a



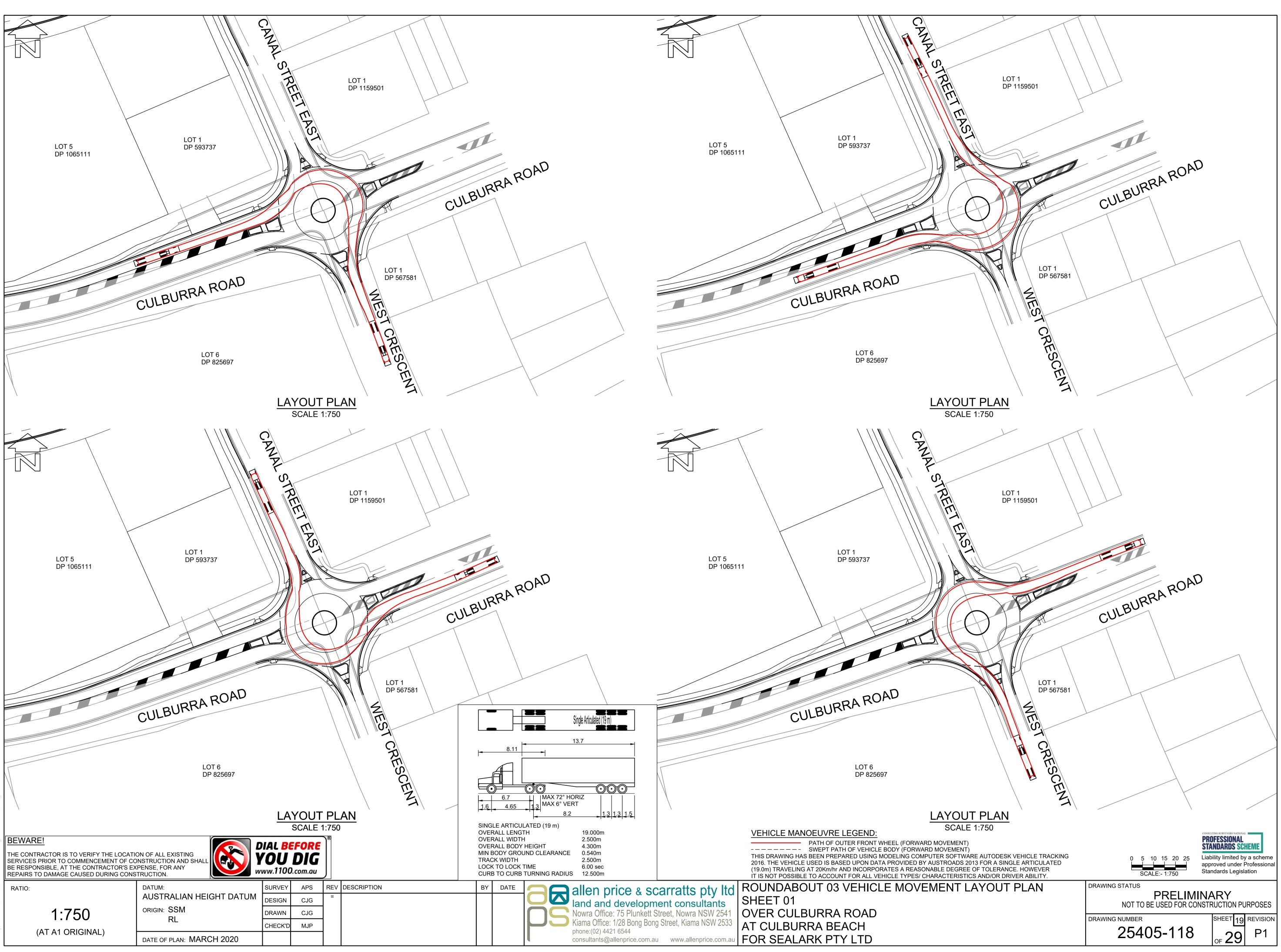
ects\20000\25000s\25405\Drawings\25405-115.

\geq		CONSULTING SURVEYORS NATIONAL PROFESSIONAL STANDARDS SCHEME
		Liability limited by a scheme approved under Professional Standards Legislation
YOUT PLAN	SCALE:- 1:750 DRAWING STATUS PRELIM	
	NOT TO BE USED FOR CO	NSTRUCTION PURPOSES
	DRAWING NUMBER 25405-115	SHEET 16 REVISION OF 29 P1

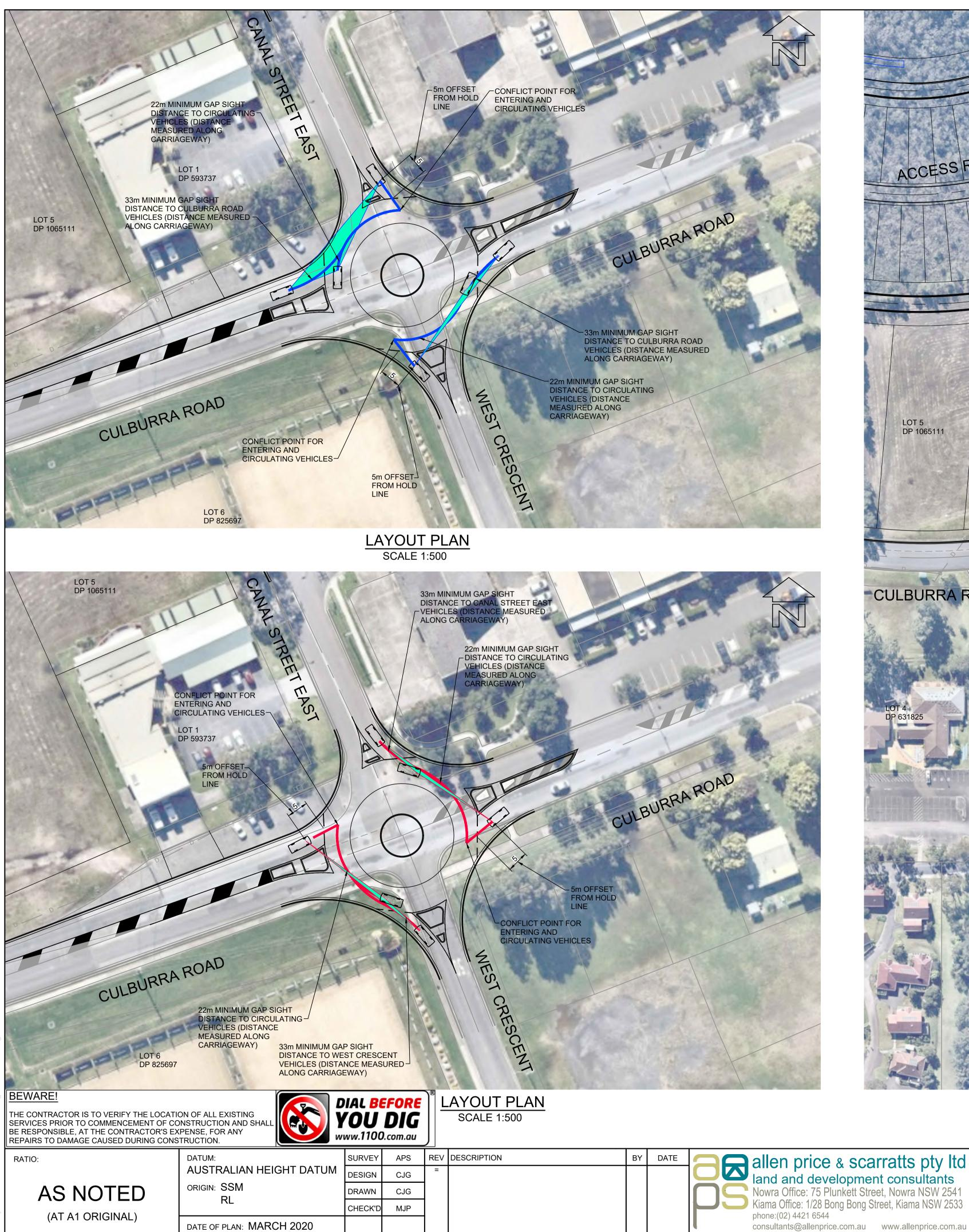




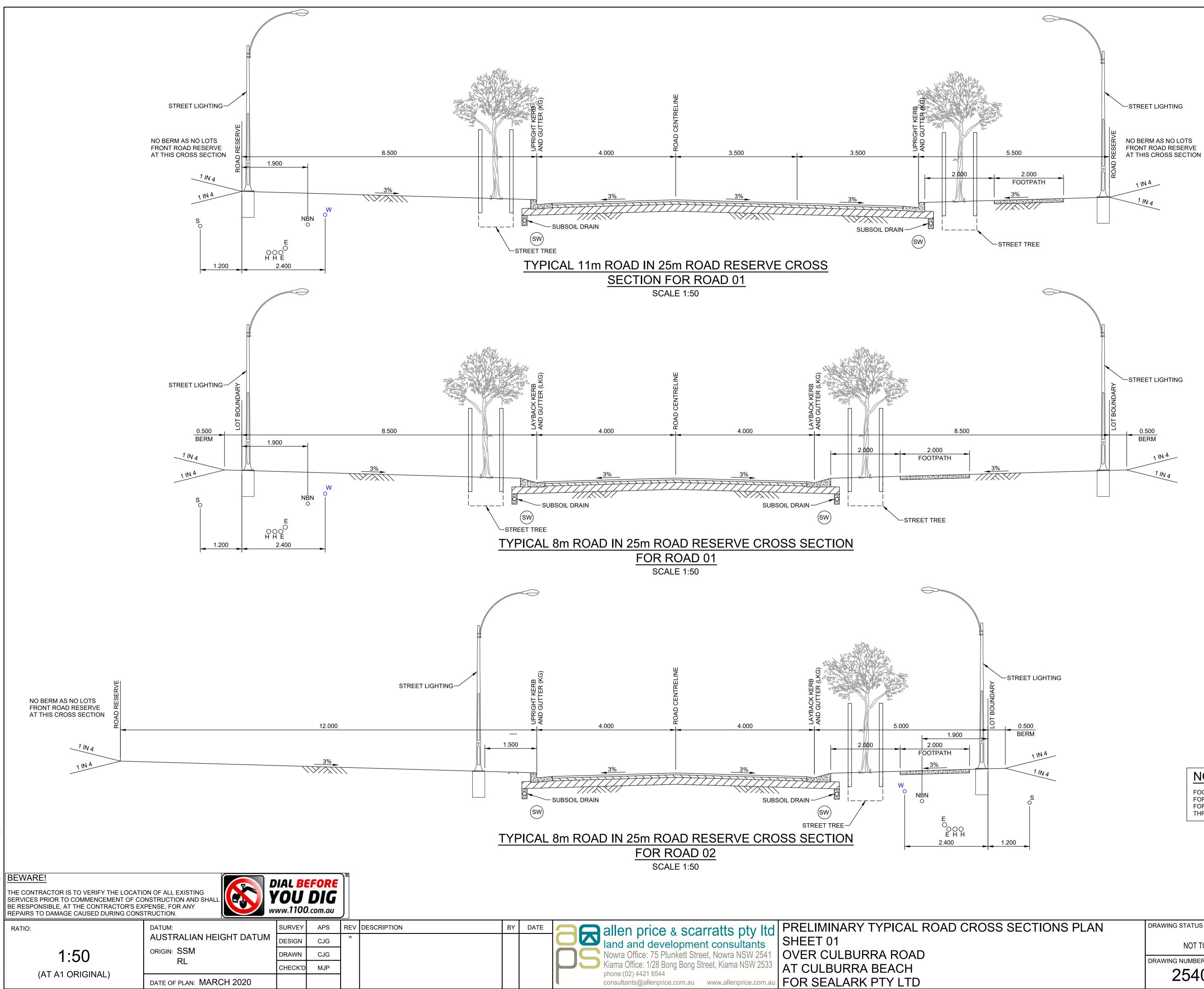
ojects\20000\25000s\25405\Drawings\25405-117.c



rojects\20000\25000s\25405\Drawings\25405-1



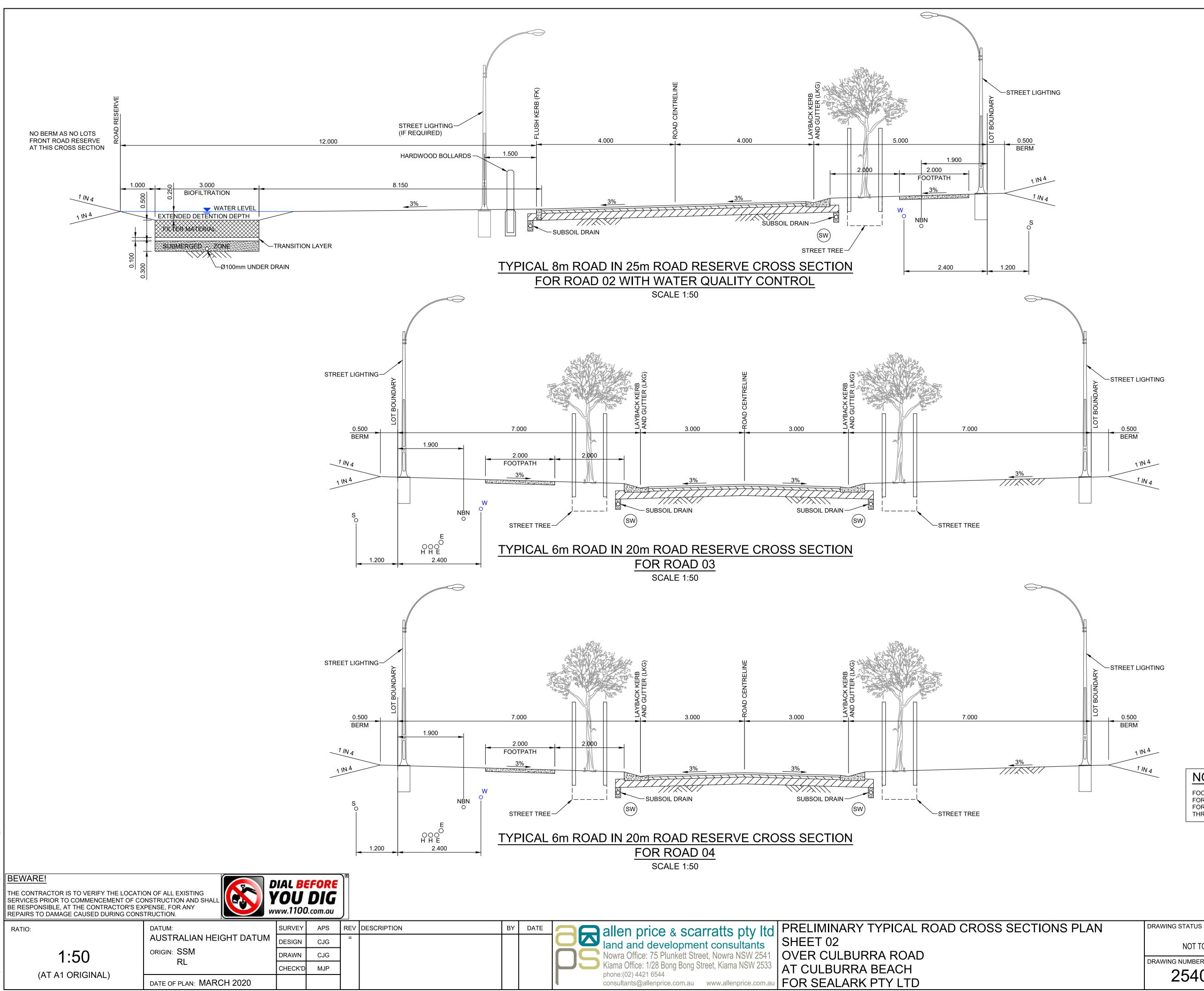




\sim	

ГΙ	Ν	G

			_
~	NOTE:		
	FOOTPATHS SHOWN ON C FOR INFORMATION ONLY. FOR CLARIFICATION OF FO THROUGH SUBDIVISION.	SEE LAYOUT PLANS	
	L	ability limited by a scheme pproved under Profession tandards Legislation	
	0 0.5	1.0 1.5 2.0 2.5 SCALE:- 1:50	
NS PLAN			
	PRELIMIN NOT TO BE USED FOR CONS		3
	DRAWING NUMBER	SHEET 21 REVISIO	N
	25405-120	oF 29 P1	



NOTE:

FOOTPATHS SHOWN ON CROSS SECTIONS ARE FOR INFORMATION ONLY. SEE LAYOUT PLANS FOR CLARIFICATION OF FOOTPATH LOCATION THROUGH SUBDIVISION.

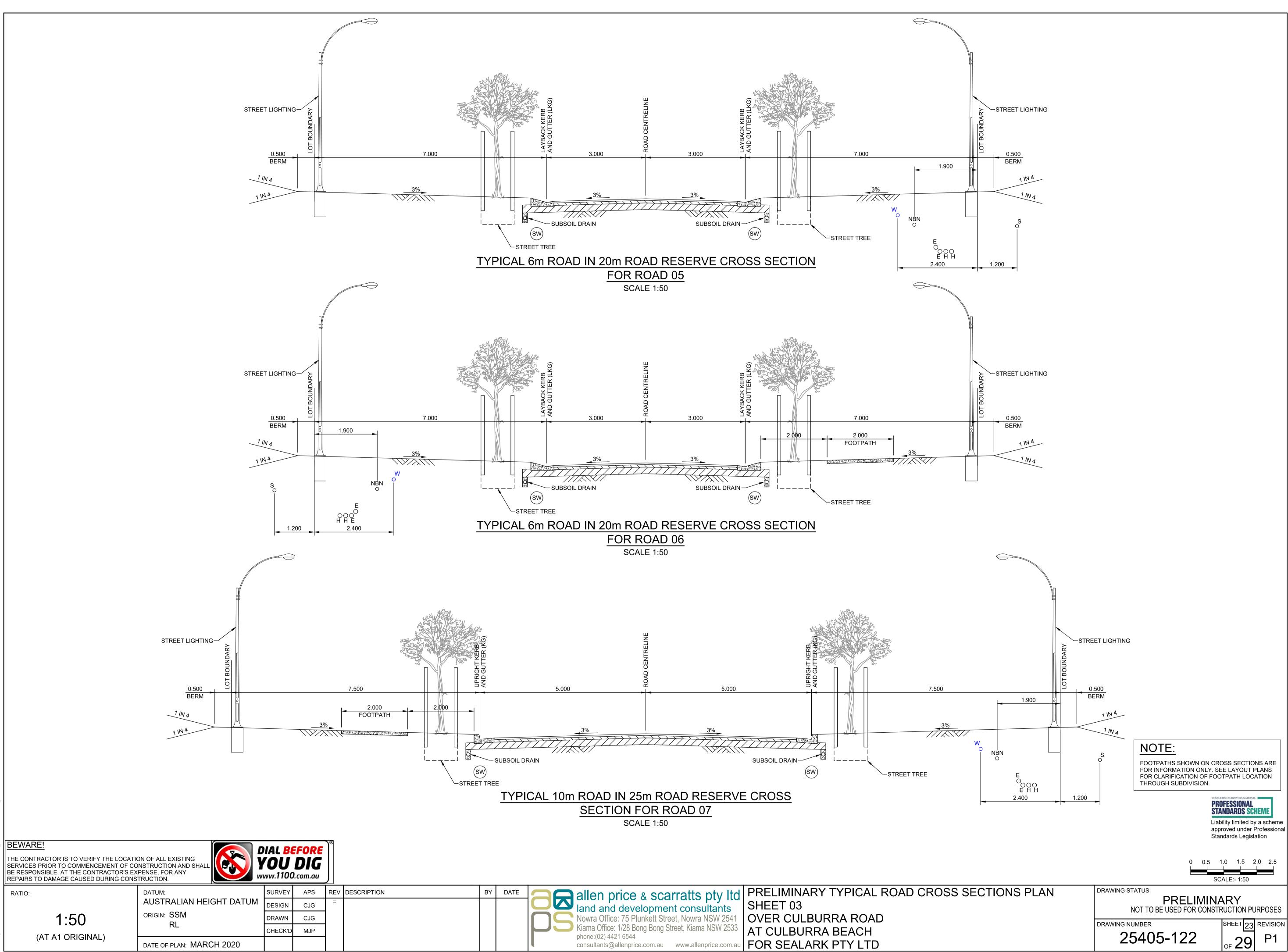
> PROFESSIONAL STANDARDS SCHEM Liability limited by a scheme

approved under Professional Standards Legislation

0.5 1.0 1.5 2.0 2.5

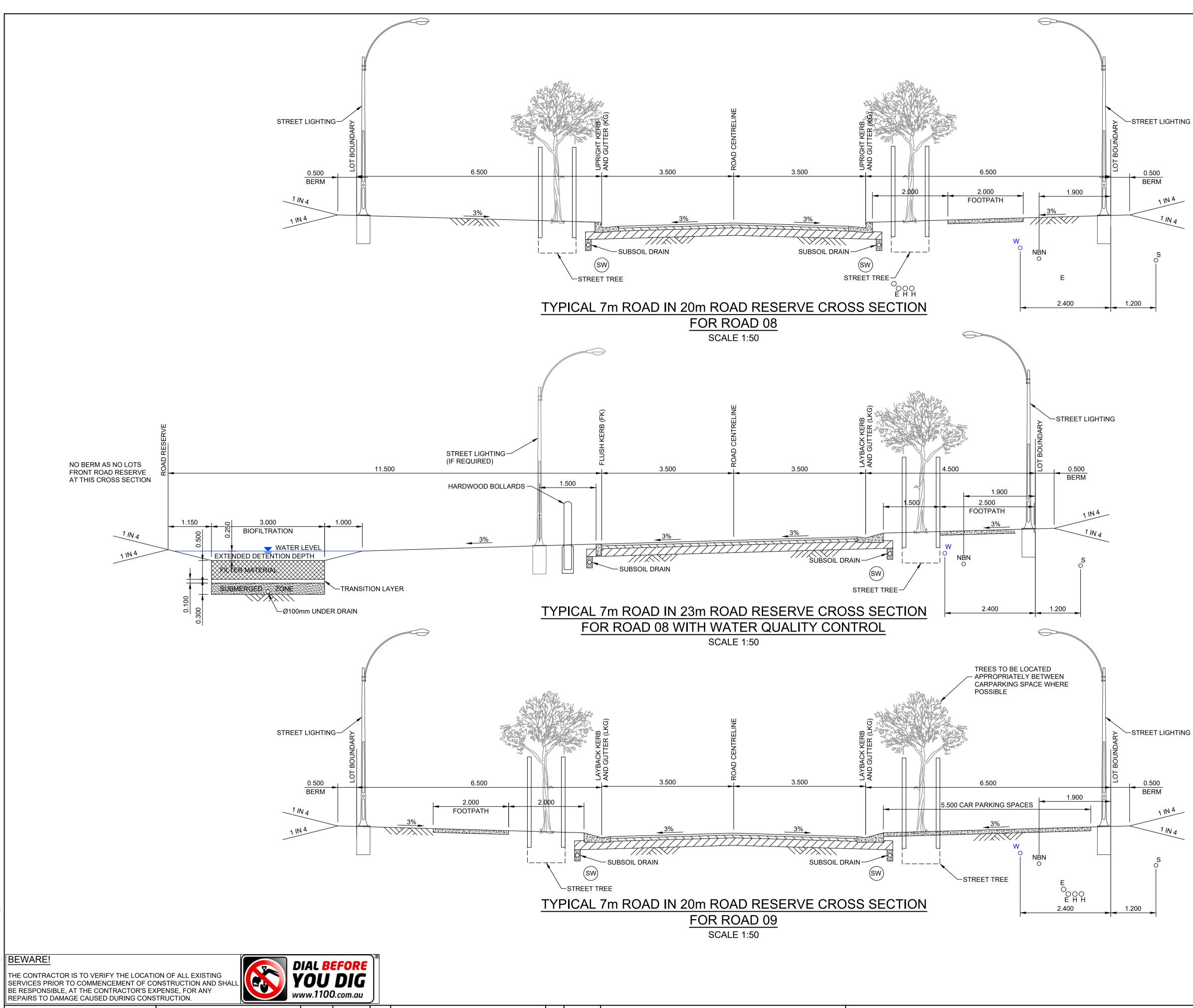
SCALE:- 1:50

PRELIMINA NOT TO BE USED FOR CONSTR		JRPOSES
DRAWING NUMBER	SHEET 22	REVISION
25405-121	₀₅ 29	P1



RATIO:

DATE OF PLAN: MARCH 2020





RATIO:

REV DESCRIPTION SURVEY APS AUSTRALIAN HEIGHT DATUM DESIGN CJG DRAWN CJG CHECK'D MJP

1:50 (AT A1 ORIGINAL)

DATE OF PLAN: MARCH 2020

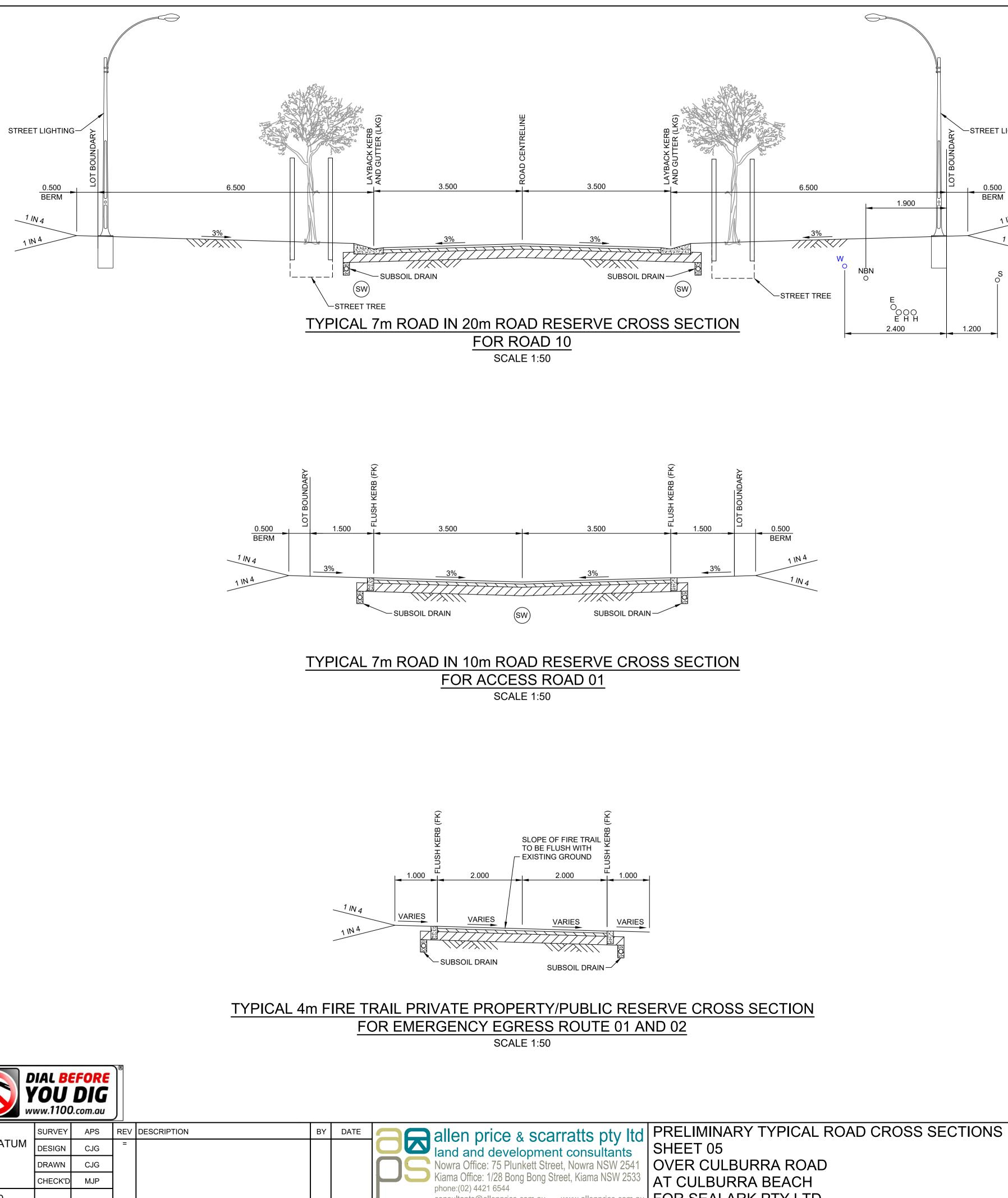
RL

ORIGIN: SSM

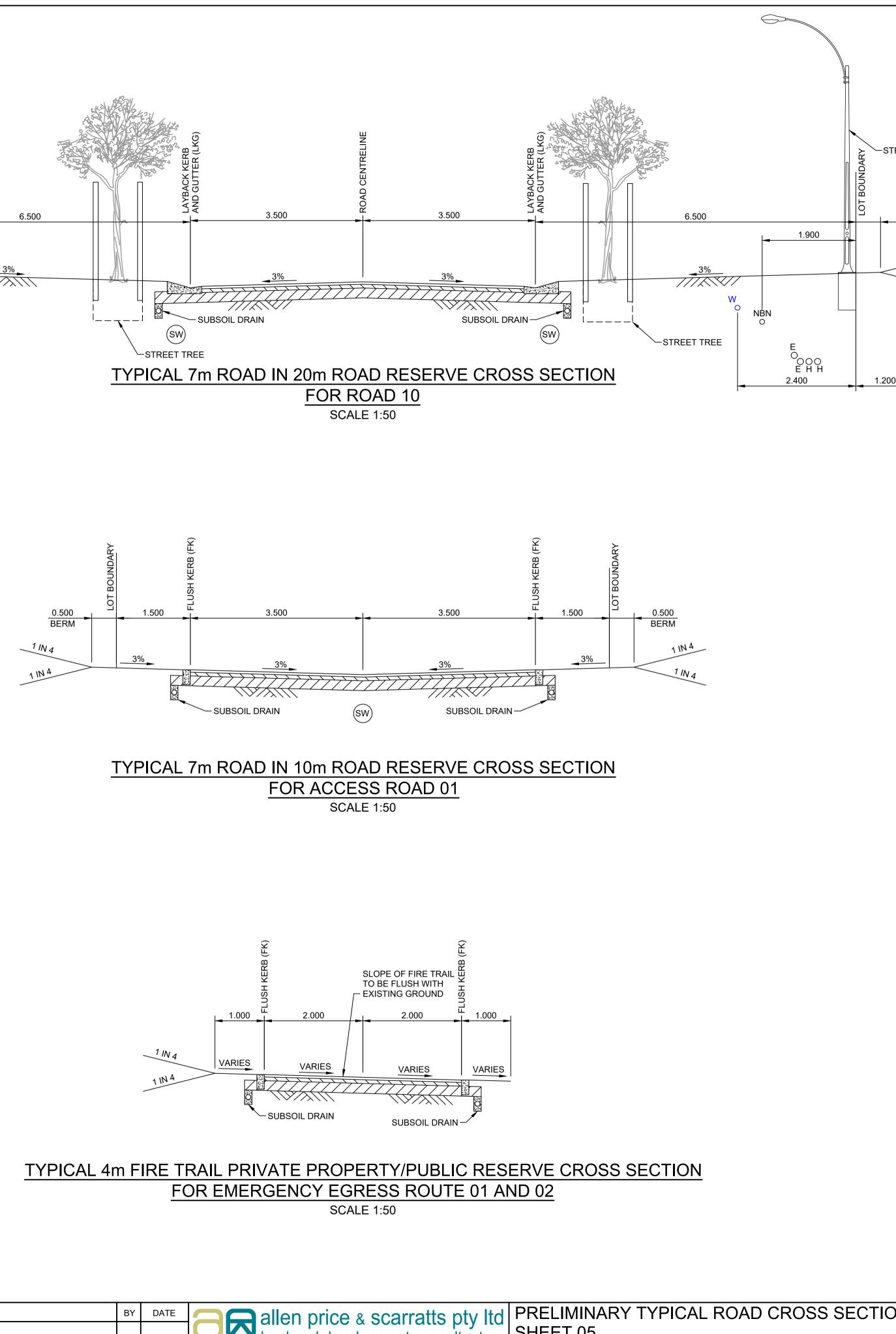
DATUM:

<u>a</u> <u>a</u> <u>a</u> <u>a</u> <u>a</u> <u>a</u> <u>a</u> <u>a</u> <u>a</u> <u>a</u>	SW STREET TREE	NOTE: Sostpaths shown on cross sections are for information only. see Layout plans for clarification of footpath location through subbivision. Information subbivision.
BY DATE Allen price & scarratts pty ltd and and development consultants Nowra Office: 75 Plunkett Street, Nowra NSW 2541 Kiama Office: 1/28 Bong Bong Street, Kiama NSW 2533 phone:(02) 4421 6544 consultants@allenprice.com.au www.allenprice.com.au	PRELIMINARY TYPICAL ROAD CROSS SECTIONS PLAN SHEET 04 OVER CULBURRA ROAD AT CULBURRA BEACH FOR SEALARK PTY LTD	DRAWING STATUS PRELIMINARY NOT TO BE USED FOR CONSTRUCTION PURPOSES DRAWING NUMBER SHEET 24 REVISION 25405-123 OF 29 P1

1 IN 4



consultants@allenprice.com.au www.allenprice.com.au



OVER CULBURRA ROAD

AT CULBURRA BEACH

FOR SEALARK PTY LTD

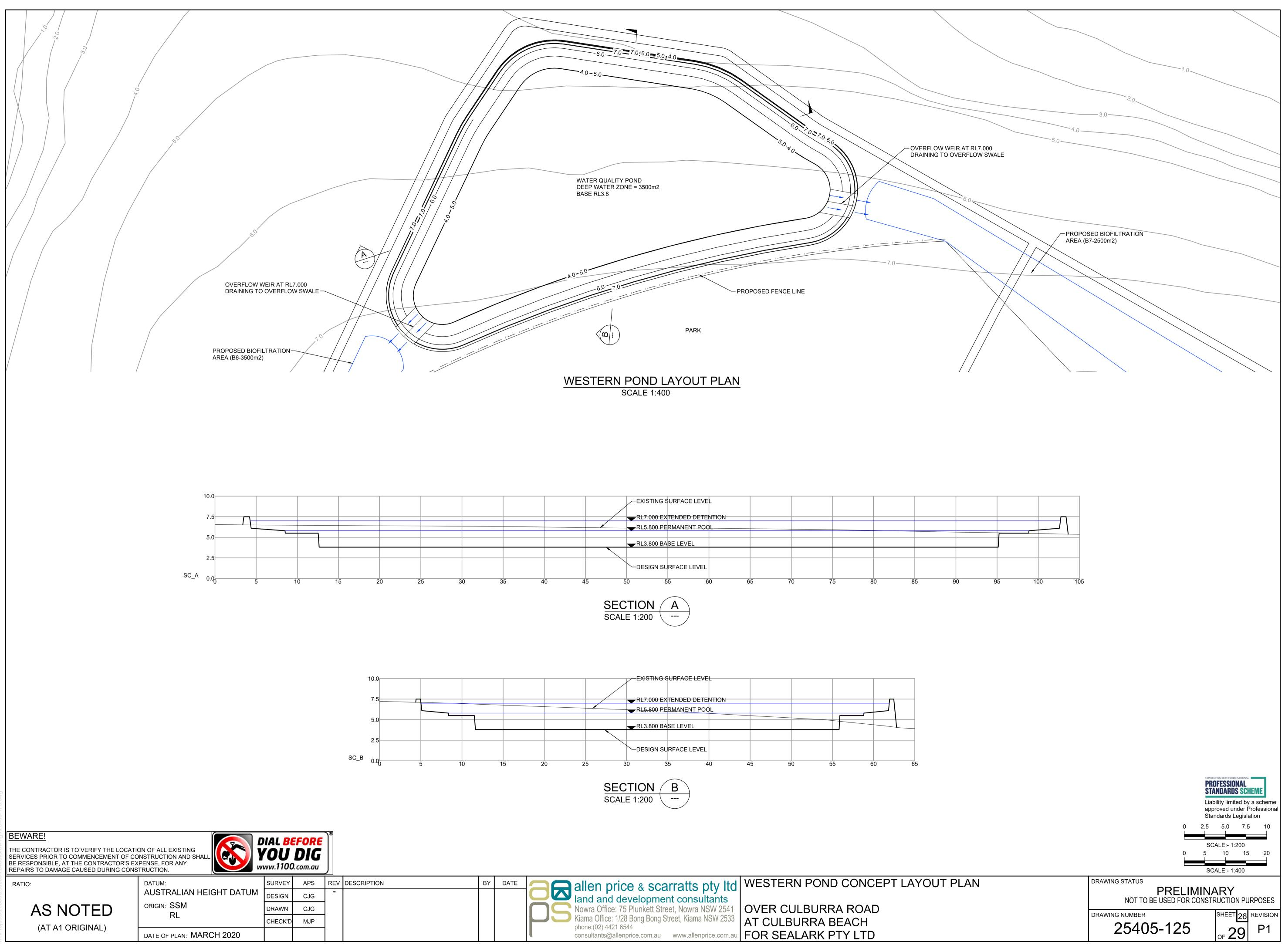
4U5\Drawin	BEWARE! THE CONTRACTOR IS TO VERIFY THE LOCATIO SERVICES PRIOR TO COMMENCEMENT OF CC BE RESPONSIBLE, AT THE CONTRACTOR'S EX REPAIRS TO DAMAGE CAUSED DURING CONS	ON OF ALL EXISTING INSTRUCTION AND SHALL PENSE, FOR ANY	IAL BE OU ww.1100		R		
SUUUS	RATIO:	DATUM:	SURVEY	APS	REV	DESCRIPTION	В
70/22		AUSTRALIAN HEIGHT DATUM	DESIGN	CJG	=		
\$\Z000	1:50	ORIGIN: SSM	DRAWN	CJG			
ojects		RL	CHECK'D	MJP			
	(AT A1 ORIGINAL)	DATE OF PLAN: MARCH 2020					

STREET LIGHTING

0.500 BERM

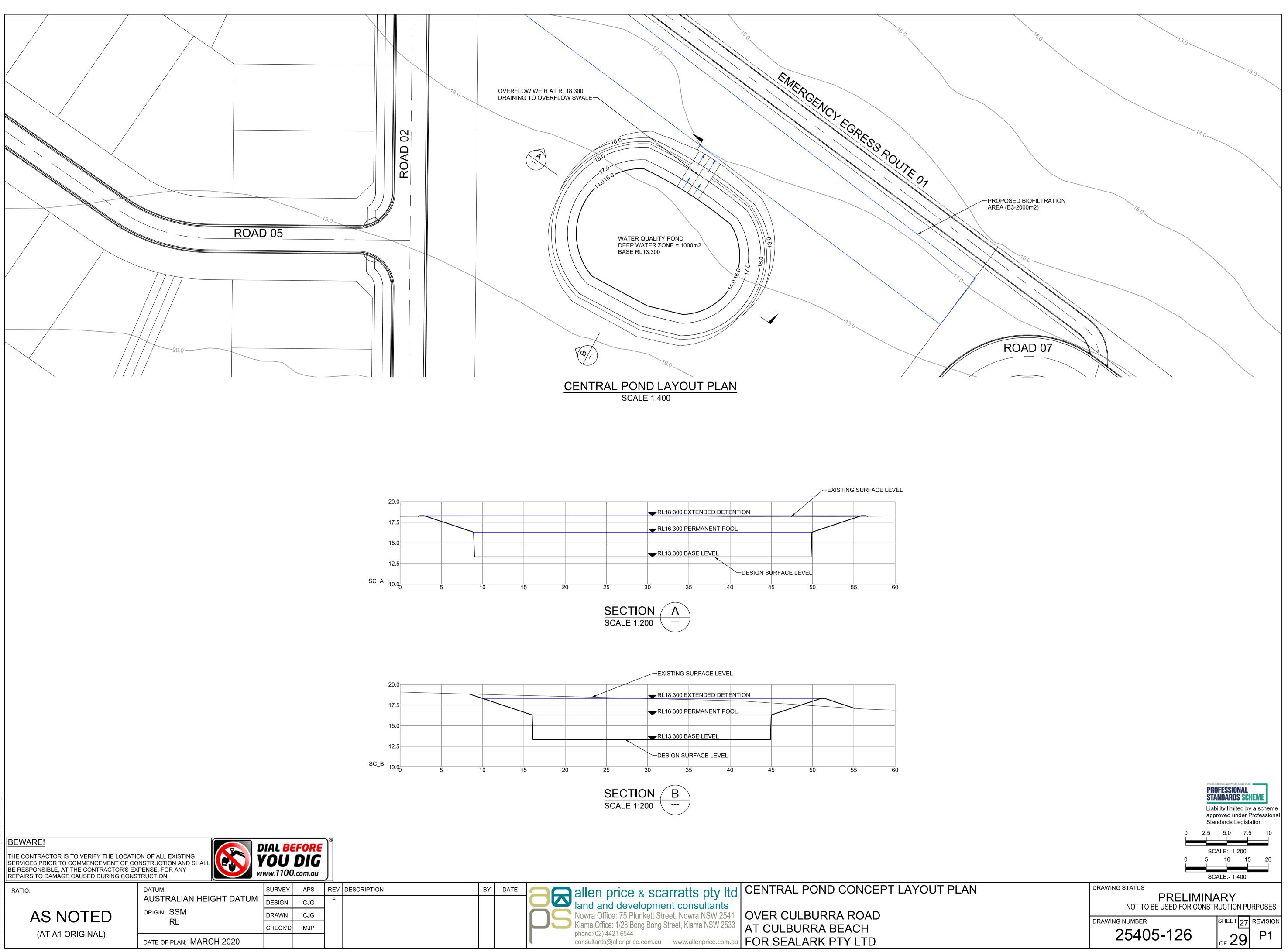
1 IN 4 $1 IN_4$

	NOTE:	
	FOR INFORMATION (N ON CROSS SECTIONS ARE ONLY. SEE LAYOUT PLANS OF FOOTPATH LOCATION SION.
		CONSULTING SURVEYORS NATIONAL PROFESSIONAL STANDARDS SCHEME Liability limited by a scheme approved under Professional Standards Legislation
	0	0.5 1.0 1.5 2.0 2.5 SCALE:- 1:50
PLAN		MINARY CONSTRUCTION PURPOSES
	DRAWING NUMBER 25405-124	SHEET 25 REVISION OF 29 P1



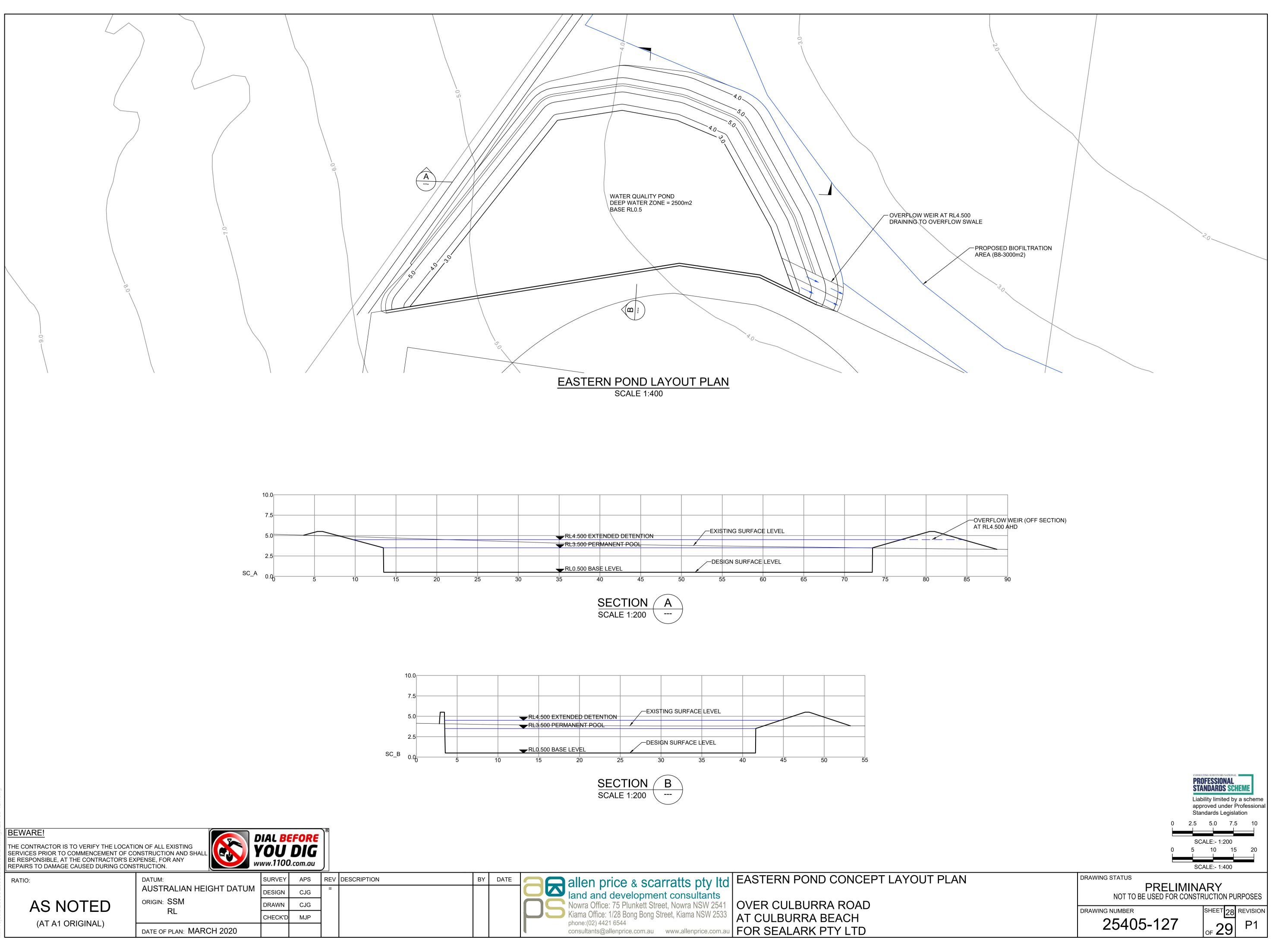
			-EXISTING S	URFACE LEVE	EL							
			RL7.000 EX	TENDED DETE	NTION							
			-RL5.800 PE									
												—
			-RL3.800 BA	SE LEVEL								
			DESIGN SU	RFACE LEVEL								
 35	40 4	15 5	0 5	5 6	60 6	5 7	70 7	75 8	30 8	5 90	0 9	5

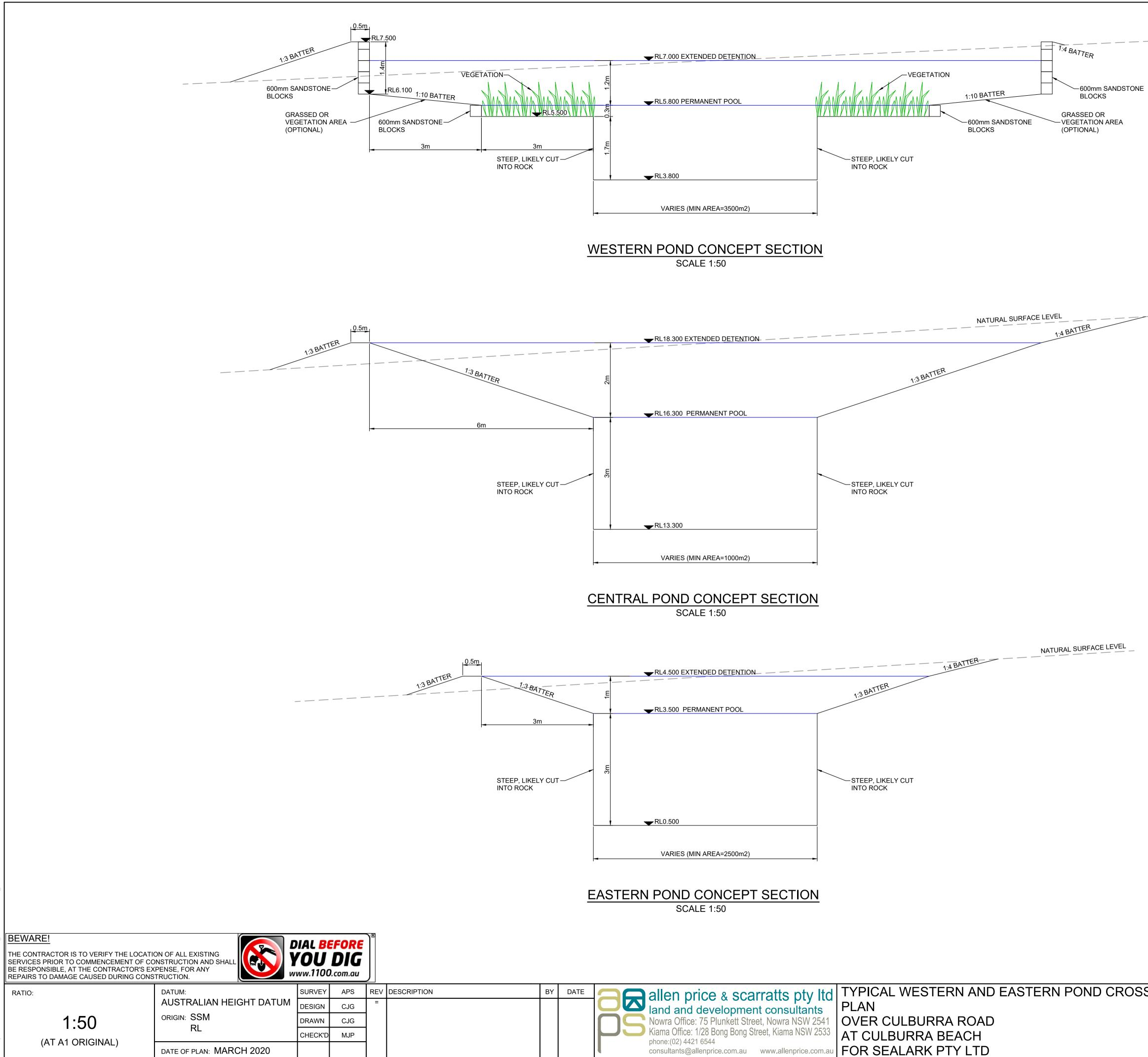
			EXI	STING SURFAC	E LEVEL					
			RL7	.000 EXTENDED	DETENTION				<u> </u>	
			RL5	.800 PERMANE	NT POOL					
			PI 3	.800 BASE LEVI	=1					
			-DES	GIGN SURFACE	LEVEL					
15	20	25	30	35	40	45	50	55	60	65



		NTION
	RL16.300 PERMANENT POC	DL
	RL13.300 BASE LEVEL	
		-DESIGN SURFACE LEVEL
10 15 20 25	30 35 40	45 50 55 60

				RL18.300 E	XTENDED DET	ENTION			
				-RL16.300 P	ERMANENT PC	OL			•
				DI 42 200 D					
 				₩RL13.300 B			J		
 0 1	5	20 2	5 30		RFACE LEVEL		45 5	50 5	5 60





ojects\20000\25000s\25405\Drawings\25405

·	
	PROFESSIONAL STANDARDS SCHEME Liability limited by a scheme approved under Professional Standards Legislation
OSS SECTIONS	SCALE:- 1:50 DRAWING STATUS PRELIMINARY NOT TO BE USED FOR CONSTRUCTION PURPOSES
	Indition be used for construction porposesDrawing numberSheet 29 Revision25405-128of 29 P1

NATURAL SURFACE LEVEL